## HYDROGEOLOGY OF THE NORTHWEST FLORIDA WATER MANAGEMENT DISTRICT

By Thomas R. Pratt, Christopher J. Richards, Katherine A. Milla, Jeffry R. Wagner, Jay L. Johnson and Ross J. Curry

### NORTHWEST FLORIDA WATER MANAGEMENT DISTRICT

Water Resources Special Report 96-4

Thomas R. Pratt Professional Geologist License No. 159 December 4, 1996

October 1996

## NORTHWEST FLORIDA WATER MANAGEMENT DISTRICT

#### **GOVERNING BOARD**

Charles W. Roberts, Chairman Hosford

E. Hentz Fletcher, Jr., Vice-Chairman Quincy

Bennett T. Eubanks, Secretary/Treasurer Blountstown

John O. de Lorge Cantonment George Willson Tallahassee Robert L. Howell Apalachicola

John R. Middlemas, Jr. Panama City M. Copeland Griswold Chumuckla Roger H. Wright Valparaiso

Douglas E, Barr - Executive Director \*

For additional information, write or call:

Northwest Florida Water Management District Route 1, Box 3100 Havana, Florida 32333-9700 (904) 539-5999

## TABLE OF CONTENTS

	rage
CHAPTER I: INTRODUCTION	1
Location	1
	-
Climate	1
Topography and Physiography	1
Land Use	2
Ground Water Monitoring	2
Limitations on Applicability	2
CHAPTER II: HYDROGEOLOGIC OVERVIEW	3
Regional Hydrostratigraphy	3
	4
Surficial Aquifer System	-
Intermediate System	4
Floridan Aquifer System	4
Sub-Floridan System	5
Ground Water Regions	5
Woodville Karst Region	5
Apalachicola Embayment Region	5
Dougherty Karst Region	6
Western Panhandle Region	6
	_
CHAPTER III: GROUND WATER ISSUES	9
Water Availability	9
Surficial Aquifer System	9
Floridan Aquifer System	9
Other Aquifers	9
Water Use Trends	9
Susceptibility to Contamination	10
Saltwater Encroachment	10
Woodville Karst Region	11
Apalachicola Embayment Region	11
Dougherty Karst Region	11
Western Panhandle Region	12
Interstate Ground Water Relationships	12
Surficial and Intermediate Aquifer Systems	12
Floridan Aguifer System	12
Abandoned Wells	13
Deep Well Injection	13
, ,	
BIBLIDGRAPHY	15
CHAPTER IV: APPENDICES	25
Appendix A: District-Wide Features	25
Appendix B: Woodville Karst Region	39
Appendix C: Apalachicola Embayment Region	53
Appendix D: Dougherty Karst Region	67
Appendix E: Western Panhandle Region	81

## LIST OF FIGURES

Figu	<u>re</u>	<u>Page</u>
1.	Correlation of Hydrogeologic Systems to Stratigraphy in the Panhandle Region	3
<b>2</b> .	Profile of the Floridan Aquifer System and Ground Water Chloride Concentrations Along the Coast of Northwest Florida	41
3.	Conceptual Freshwater/Saltwater Relationship in the Coastal Portion of the Western Panhandle Region	12
: .	Appendix A: District-Wide Features	
A-1	Map of the Northwest Florida Water Management District	27
A-2	Physiography and Rivers in the Northwest Florida Water Management District	28
A-3	Ground Water Regions in the Northwest Florida Water Management District	29
A-4	Ground Water Quality Monitoring Sites in the Northwest Florida Water Management District	30
A-5	Occurrence and Extent of Hydrogeologic Units in the Northwest Florida Water Management District	31
A-6	Aerial Extent of Stratigraphic Units Composing the Intermediate System	32
A-7	Aerial Extent of Stratigraphic Units Composing the Floridan Aquifer System	33
8-A	Geologic Structures Influencing Subsurface within Northwest Florida	34
A-9	Estimated Transmissivity Distribution for the Floridan Aquifer System	35
A-10	Potentiometric Surface of the Floridan Aquifer System in the Vicinity of Fort Walton Beach, Florida, in June and July of 1995	36
A-11	Generalized Ground Water Availability from the Floridan Aquifer System	37
A-12	Estimated 1990 Pumpage from All Ground Water Sources for All Uses	38
	Appendix B: Woodville Karst Region	
B-1	Township and Range Regional Locational Reference for Woodville Karst Region	41
B-2	Distribution of Hydrogeologic Data Control	42
B-3	Thickness Distribution for the Surficial Aguifer System	43

## LIST OF FIGURES (continued)

B-4 B-5	Altitude of the Top of the Intermediate System	44
B-5		
	Thickness of the Intermediate System	45
B-6	Altitude of the Top of the Floridan Aquifer System	46
B-7	Thickness of the Floridan Aquifer System (Undifferentiated)	47
B-8	Altitude of the Top of the Sub-Floridan System	48
B-9	Potentiometric Surface of the Floridan Aquifer System, May 1986	49
B-10	Total Dissolved Solids Concentrations for Ground Water from the Floridan	50
	A STATE OF S	
٠.	Appendix C: Apalachicola Embayment Region	
C-1	Township and Range Regional Locational Reference for the Apalachicola Embayment Region	55
C-2	Distribution of Hydrogeologic Data Control	56
C-3	Thickness Distribution for the Surficial Aquifer System	57
C-4	Altitude of the Top of the Intermediate System	58
C-5	Thickness of the Intermediate System	59
C-6	Altitude of the Top of the Floridan Aquifer System	60
C-7	Thickness of the Fioridan Aquifer System (Undifferentiated)	61
C-8	Altitude of the Top of the Sub-Floridan System	62
C-9	Potentiometric Surface of the Floridan Aquifer System, May 1986	63
C-10		64
	Appendix D: Dougherty Karst Region	
D-1	Township and Range Regional Locational Reference for the Dougherty  Karst Region	69
D-2	Distribution of Hydrogeologic Data Control	70
	B-6 B-7 B-8 B-9 B-10 C-1 C-2 C-3 C-4 C-5 C-6 C-7 C-8 C-9	B-6 Altitude of the Top of the Floridan Aquifer System (Undifferentiated) B-7 Thickness of the Floridan Aquifer System (Undifferentiated) B-8 Altitude of the Top of the Sub-Floridan System. B-9 Potentiometric Surface of the Floridan Aquifer System, May 1986. B-10 Total Dissolved Solids Concentrations for Ground Water from the Floridan Aquifer System  Appendix C: Apalachicola Embayment Region  C-1 Township and Range Regional Locational Reference for the Apalachicola Embayment Region  C-2 Distribution of Hydrogeologic Data Control.  C-3 Thickness Distribution for the Surficial Aquifer System  C-4 Altitude of the Top of the Intermediate System.  C-5 Thickness of the Intermediate System.  C-6 Altitude of the Top of the Floridan Aquifer System  C-7 Thickness of the Floridan Aquifer System (Undifferentiated)  C-8 Altitude of the Top of the Sub-Floridan System.  C-9 Potentiometric Surface of the Floridan Aquifer System, May 1986.  C-10 Total Dissolved Solids Concentrations for Ground Water from the Floridan Aquifer System  D-1 Township and Range Regional Locational Reference for the Dougherty Karst Region

## LIST OF FIGURES (continued)

Figu	<u>re</u>	Page
D-3	Thickness Distribution for the Surficial Aquifer System	71
D-4	Altitude of the Top of the Intermediate System	72
D-5	Thickness of the Intermediate System	73
D-6	Altitude of the Top of the Floridan Aquifer System	74
D-7	Thickness of the Floridan Aquifer System (Undifferentiated)	75
D-8	Altitude of the Top of the Sub-Flondan System	76
D-9	Potentiometric Surface of the Floridan Aquifer System, May 1986	. 77
D-10	Total Dissolved Solids Concentrations of Ground Water in the Floridan Aquifer System	78
	Appendix E: Western Panhandle Region	
E-1	Township and Range Regional Locational Reference for the Western Panhandle Region	83
E-2	Distribution of Hydrogeologic Data Control	84
E-3	Thickness Distribution for the Surficial Aquifer System	85
E-4	Altitude of the Top of the Intermediate System	86
E-5	Thickness of the Intermediate System	87
E-6	Altitude of the Top of the Floridan Aquifer System	88
E-7	Thickness of the Upper Limestone of the Floridan Aquifer System	89
E-8	Thickness of the Floridan Aquifer System (Undifferentiated)	90
E-9	Altitude of the Top of the Bucatunna Clay Confining Unit	91
E-10	Thickness of the Bucatunna Clay Confining Unit	92
E-11	Altitude of the Top of the Lower Limestone of the Floridan Aquifer System	93
E-12	Thickness of the Lower Limestone of the Fioridan Aquifer System	94
E-13	Altitude of the Top of the Sub-Floridan System	95
E-14	Potentiometric Surface of the Floridan Aguifer System, May 1986	96

## LIST OF FIGURES (continued)

<u>Figure</u>			Page
E-15 Total Dissolved Solids Concentrations for Ground Water from the Floridan Aquifer System			
			•

## LIST OF TABLES

Table		Page
81	Typical Lithology of Hydrogeologic Systems within the Woodville Karst Region	51
Cŧ	Typical Lithology of Hydrogeologic Systems within the Apalachicola Embayment Region	65
D1	Typical Lithology of Hydrogeologic Systems within the Dougherty Karst Region	79
E1	Typical Lithology of Hydrogeologic Systems within the Western Panhandle Region	98

#### **ACKNOWLEDGEMENTS**

Sincere appreciation is extended to the many individuals who hava contributed to the understanding of the hydrogeology of tha Northwest Flonda Water Management District over the years. Thanks are extended to Douglas Barr, Honesto Roaza, Walt Schmidt, Frank Rupert, Gary Maddox and Tom Scott for their meaningful discussions and suggestions. Special thanks are in order for former colleagues who aided in the completion of this project. Tom Allen, John Barksdale, Steve Bedowsky, Brian Caldwell, Linda Clemens, Breck Dalton, Bruce Moore, Wyndy Riotte and Keith Wilkins. The efforts and interests of Aida Bahtijarevic, Maria Culbertson, Peggy Geltman, Diedre Hamil, Valerie Johnson, Etaine McKinnon, Gary Miller, Hank Montford, Paul O'Rourke, Ferdouse Sultana and Patty Wagnar are gratefully acknowledged. Their knowledge and talents in producing this publication made the project a success. This study was completed under the general supervision of Douglas E. Barr, Executive Director.

The data and interpretations presented here are the products of programs and activities conducted at the District since its inception. Of particular significance to improving our understanding of ground water resources in northwest Fiorida has been the contribution of the Ground Water Quality Monitoring Pmgram of the Fiorida Department of Environmental Protection. This program, created by the Water Quality Assurance Act of 1983 has, since 1985, supported the maintenance and sampling of monitor wells located throughout the District. Many of the interpretations and analyses found in this report were funded, in part, through this program. Rick Copeland, Jackye Bonds, Cindy Cosper, Penn Craig, Tim Glover, Gary Maddox, David Ouellette, Andrew Priest, Jay Silvanima, and, especially, Paul Hansard have, over the years, contributed much to the success of monitoring conducted under the Ground Water Quality Monitoring Program in northwest Florida.

Thanks are also in order for the many individuals who have, over the years, sampled wells for the Ground Water Quality Monitoring Program at the Northwest Florida Water Management District, including Kenny Hamilton, Jean Menne, Brooks Baldwin, Aaron Cohen, Toby Benoit, Steve Davis and J Peterson.

#### CHAPTER I: INTRODUCTION

Most ground water-related studies in northwest Florida are not comprehensive for the entire panhandle area. Many reports describe the hydrogeology of only a single county or several adjacent counties. These studies often neglect adjacent areas that may significantly influence the ground water conditions within a specific study area. Many reports are outdated, as definition and terminology changes have occurred through the years. It is sometimes difficult to correlate data from reports separated by 10 to 20 years. Most studies that include the entire northwest Florida area are regional in scope, ranging from statewide to the entire southeastern United States. These types of studies necessarily neglect locally significant areas or discrete aspects of the ground water resources of northwest Florida.

The objectives of this report are to integrate local and regional aspects of ground water in the panhandle region and to update related definitions and descriptions. These descriptions and definitions are intended to form the foundation of future work, which will contribute to the database presented in this report. It is expected that these descriptions and definitions will be refined as new data become available.

This report describes and interprets the basic hydrogeologic framework of northwest Florida and provides a rationale for definitions and delineations. The hydrogeologic systems are correlated to stratigraphy as well as to geologic structure. Due to the diversity of ground water settings, many different conditions can impact the resource in a particular area. These settings and impacting conditions are presented and discussed.

Much of this report will focus on the Fioridan Aquifer System and the Sand-and-Gravel Aquifer because of their importance as the principal sources of drinking water in northwest Fiorida. This focus is not intended to de-emphasize the significance of the minor aquifer systems. The characteristics of the minor systems and their relationship to the major hydrogeologic systems are also presented here.

Every attempt has been made to standardize terminology as defined by the Fiorida Geological Survey (FGS) and the Southeastern Geological Society Ad Hoc Committee on Florida Hydrostratigraphic Unit Definition (hereinafter referred to as the Ad Hoc Committee, 1986). Deviations from the recommended terminology have been made to simplify and clarify the terminology of the Ad Hoc Committee and to describe unique conditions within the Northwest Florida Water Management District. These deviations are described within the text.

#### Location

The Northwest Florida Water Management District (NWFWMD) was created by the 1972 Florida Legislature with the passage of the Water Resources Act (Chapter 373, Florida Statutes). The NWFWMD encompasses an area of about 11,200 square miles. This includes 16 counties, from Escambia County in the west through half of Jefferson County in the east, where it borders the Suwannee River Water Management District (Figure A-1). Seven surface water basins are associated with major rivers within the NWFWMD's boundaries: the Perdido, the Escambia, the Blackwater-Yellow, the Choctawhatchee, the Apalachicola-Chipola, the Ochlockonee, and the St. Marks (Figure A-2). Ground water resources underlying northwest Florida are divided into four major regions: the Woodville Karst Region, the Apalachicola Embayment Region, the Dougherty Karst Region, and the Western Panhandle Region (Figure A-3).

Rules adopted by the NWFWMD govern various aspects of water management including: storage of surface waters, water well construction, consumptive uses of water, and agricultural and forestry surface water management. The NWFWMD has been vested with responsibility for ensuring availability of adequate water supplies and long-term water resource integrity, and must fulfill all other provisions of Chapter 373, Florida Statutes. The primary objectives of the NWFWMD include: (1) to ensure an adequate supply of

water for all reasonable and beneficial purposes through the promotion of conservation, resource protection, and development of alternative water supplies; (2) to provide for the protection and enhancement of natural systems through integrated land and water resource management programs; (3) to minimize harm from flooding and otherwise protect the health, safety, and welfare of the residents; and (4) to protect, maintain, and improve the quality of ground and surface water resources. Additionally, the NWFWMD strongly supports public awareness and education regarding water resource management issues.

#### Climate

The climate of northwest Florida is generally humid to sub-tropical, with warm summers and mild winters. Temperatures average 81°F in the summer and 54°F during the winter (Fernald and Patton, 1984). Normal annual rainfall ranges from about 55 to 67 inches per year. Average annual rainfall is generally highest in the western portion of the NWFWMD and lowest in the eastern portion. Average monthly rainfall ranges between three and eight inches (Fernald and Patton, 1984). There are two distinct rainy seasons each year, the first resulting from frontal storm systems during the winter and early spring, and the second occurring during the summer as a result of afternoon and evening thunderstorms.

Although the NWFWMD generally has an abundant supply of rainfall, droughts periodically occur. Fall and late spring tend to be drier periods. Annual rainfall may vary as much as 50 percent from the average. Many locations have experienced as little as 40 and as much as 80 inches per year. During the past 100 years, the period of the mid-1950s had the lowest rainfall totals, while the mid-1960s had the highest.

#### Topography and Physiography

The topography and resultant physiography of northwest Florida are the products of stream and sea wave activity over the past 15 million years. The major physiographic features include the Northern Highlands, the Mananna Lowlands (Dougherty Karst Plain, Figure A-3), and the Coastal Lowlands (Figure A-2). The Northern Highlands extend across the northern part of the panhandle and north into Alabama and Georgia. Significant landforms within the Northern Highlands include the Tailahassee Hills, Grand Ridge, New Hope Ridge, and the Western Highlands. The Western Highlands and the Tailahassee Hills are separated by the physiographic province referred to as the Marianna Lowlands. Grand Ridge and New Hope Ridge are remnant highland features bordering the southern edge of the Marianna Lowlands. The southern limit of the Northern Highlands is marked by a regionally-extensive outfacing scarp reterred to as the Cody Scarp. Elevations in the highlands area range from 50 to 345 teet above sea level.

The Cody Scarp represents the northern extent of a Pleistocene sea level transgression that removed Miccene and Plicene sediments to expose the underlying carbonates of the St. Marks Formation and Suwannee Limestone. This area of exposed carbonates is reterred to as the Woodville Karst Plain and represents a distinct physiographic subregion of the larger Woodville Karst Region.

The Mananna Lowlands is actually the southern extent of the Dougherty Karst Plain (Figure A-3), which extends into southeast Alabama and southwest Georgia. The Marianna Lowlands is a product of stream erosion and ground water dissolution activity. The highlands that formerly existed in this area have been reduced, primarily by the major rivers and streams: the Chattahoochee-Apalachicola, Chipola and Choctawhatchee rivers, and Holmes Creek (Figure A-2). The karst plain is well drained and contains many visible sinkholes, as well as paleosinks which have no surface expression. Many areas lack well-defined surface drainage patterns due to the capture of runoff by the subsurface through internal drainage. Elevations within the karst plain range from near sea level to 245 feet above sea level.

The Coastal Lowlands lie south of the Northern Highlands and are adjacent to the coastline. Elevations are low, ranging from sea level to about 100 feet above sea level. The land in many areas is poorly drained due

1

to a flat topography and associated high water table. Landforms present within this province include barrier islands, lagoons, estuaries, sand-dune ridges, and relict spits and bars, all of which are the result of marine processes.

#### Land Use

Approximately 60 percent (6,700 square miles) of the 11,200 square miles comprising the NWFWMD is forested lands (Fernald and Patton, 1984). Forest industries own about 25 percent (2 million acres) of the land in northwest Florida. About 20 percent of the land is owned by state and federal government. These lands include: national forests, state parks and forests, NWFWMD water management lands along major rivers, and several large military bases of which a major portion is forested land.

Agricultural lands comprise about 16 percent of the land in northwest Flonda (Fernald and Patton, 1984). Most of the agricultural lands are scattered across the Northern Highlands portion of the panhandle. The remainder of the non-urban land is divided between forested wetlands, watarbodies, and nonforested wetlands and barren lands, covering ten, six, and two percent of the NWFWMD, respectively (Femald and Patton, 1984).

Urban areas account for about six percent of northwest Florida (Fernald and Patton, 1984). High population densities exist in Pensacola, Ft. Walton Beach vicinity, Panama City, and Tallahassee. The coastal area is extensively developed between Pensacola and Panama City. The panhandle is generally rural, with an overall population density of less than 75 persons per square mile.

#### **Ground Water Monitoring**

Ground water monitoring was first initiated in northwest Florida during the early 1930s. Originally, monitoring consisted of observing water-level fluctuations in a few wells in the major urban areas of the panhandle. The NWFWMD has, through the years, expanded and refined the original network due to population growth, the importance of ground water as a source of drinking water, and increasing incidents of ground water contamination. In the earlier days of data collection, the U.S. Geological Survey (USGS) maintained and operated ground water data collection efforts as part of the federal mission. The NWFWMD has been involved in hydrologic data collection since 1976, when it entered into a cooperative agreement with the USGS. This joint agreement remained in effect from 1976 through 1989. In 1983, the Florida Legislature passed the Water Quality Assurance Act mandating the Department of Environmental Regulation (now the Department of Environmental Protection) to establish a statewide ground water quality monitoring network in cooperation with other federal and state agencies, including Florida's five water management districts (Florida Statutes, Section 403.063). The NWFWMD now maintains and operates a part of this network consisting of more than 300 wells distributed throughout northwest Florida (Figure A-4). These wells penetrate and tap all the aquifer systems underlying northwest Florida.

The goals of data collection are to establish baseline ground water quality information, detect and predict trends and changes in water quality, define the hydrogeologic framework, and describe the basic hydrogeologic conditions present for each hydrogeologic system through time. Trends in data can be identified and assessed in order to recognize threats to the resource and to make predictions that allow for management and preservation of ground water resources. Additionally, the dissemination of this data to other government agencies and to the general public assists in solving and supporting local issues.

#### Limitations on Applicability

The maps presented in this report were prepared at scales that preclude their direct application to site-specific interpretations. Because of the heterogeneous nature of geologic media and the limited geologic control available when these maps were prepared, site-specific conditions may vary from the information presented herein. Accordingly, the maps presented in this report should be used with care when the scale of the area of interest is substantially different from the scale at which the maps were prepared.

#### CHAPTER II: HYDROGEOLOGIC OVERVIEW

#### Regional Hydrostratigraphy

This report is not intended to contradict previous hydrogeologic terminology but to clarify and provide more consistent definitions throughout the panhandle. The inconsistent use of hydrogeologic terminology has long been recognized. Terms such as shallow aquifer, sand aquifer, water-table aquifer, non-artesian aquifer, limestone aquifer, secondary artesian aquifer, deep aquifer, principal aquiter, Hawthorn aquifer, Suwannee aquifer, St. Mark's aquiter, upper confining unit, water-bearing zone of upper confining unit, Pensacola Clay confining unit, Hawthorn confining bed, lower confining bed, etc. have confused understanding of the hydrogeologic framework. Most of the preceding terms are generic and can have a variety of meanings. In northwest Florida, the hydrogeologic framework is divided into four groups of sediments that constitute distinct hydrogeologic systems.

Each system is a collection of lithologic beds that share certain hydrogeologic characteristics. Systems are defined by their ability to conduct or retard the flow of water and, thus, are not constrained by lithologic or stratigraphic boundaries. In general, boundaries between systems separate lithologically distinct units. In some cases, due to variations in a lithologic unit's ability to conduct water, a system boundary may occur within a stratigraphic unit. In descending order from land surface, the four systems are: the Surficial Aquiter System (which includes the Sand-and-Gravel Aquifer); the Intermediate System; the Floridan Aquiter System; and the Sub-Floridan System. Figure 1 correlates regional stratigraphy to the hydrogeologic systems and shows the variability of the hydrogeologic framework across the panhandle. The lithostratigraphic units in the figure are not necessarily shown in correct chronostratigraphic position.

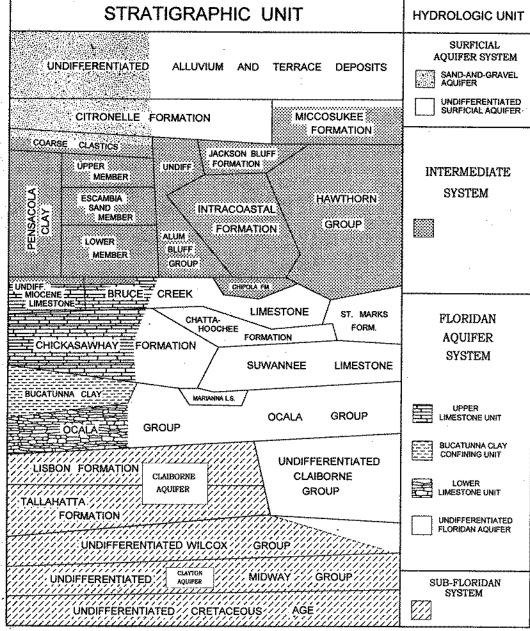
The system definitions presented here are a modification of those presented by the Ad Hoc Committee (1986). In northwest Florida, the Ad Hoc Committee recognized three aquifer systems (the surficial aquifer system, the intermediate aquifer system and the Floridan aquifer system) and two confining units (the intermediate confining unit and the sub-Floridan confining unit). This report modifies the Ad Hoc Committee definitions in two ways. First, the intermediate confining unit and intermediate aquifer system are combined into the Intermediate System. This combination recognizes the fact that the intermediate confining unit and intermediate aquifer system occupy the same hydrostratigraphic position between the Surficial Aquifer System and the Floridan Aquifer System. Accordingly, the complex series of confining and water-bearing lithologies comprising the intermediate confining unit/aquifer system are combined and elevated to system status. Second, the sub-Floridan confining unit is elevated to system status. This recognizes the fact that, in northwest Florida, the Sub-Floridan System contains minor aquifers. This report further deviates from the Ad Hoc Committee recommendations by capitalizing each of the four system names.

Use of the terms "region" and "regionally" are slightly altered from the Committee recommendations. The Committee recommended the use of "region" to specify a spatial extent approximating (or larger than) the size of a water management district. Here the term reters to features that range in size from several counties to the major part of the NWFWMD. This usage most closely corresponds the Ad Hoc Committee's "sub-regional" term.

Due to their lithologic characteristics, the Surficial Aquifer System and Floridan Aquifer System have properties that allow for the storing and transmitting of ground water; however, these aquifer systems are vastly different in that, due to variations in composition and thickness, each has different water-yielding properties. The Intermediate and Sub-Floridan systems function as groups of sediments that retard the vertical movement of ground water. The Intermediate System limits the exchange of water between the Surficial Aquifer System and the Floridan Aquifer System. The Sub-Floridan System forms the base of the Floridan Aquifer System ground water flow regime.

#### NORTHWEST FLORIDA WATER MANAGEMENT DISTRICT

Western Central Eastern
Panhandle Panhandle



NOTE: UTHOSTRATIGRAPHIC UNITS ARE NOT NECESSARILY SHOWN IN CORRECT CHRONOSTRATIGRAPHIC POSITION.

Figure 1. Correlation of Hydrogeologic Systems to Stratigraphy in the Panhandle Region.

·

The greater the percentage of continuously occurring clay beds and the thicker the clayey sequence, the more effective the Intermediate System is in retarding vertical movement. Geographically, the Intermediate System displays variable characteristics due to lithologic and thickness changes. Where the system is thin or less clayey, or where the beds are breached by higher permeability sediments, the Intermediate System is "leaky" and vertical movement of water to the underlying Floridan Aquiter System is more effective. In portions of northwest Florida, the Intermediate System contains minor aquifers. These aquifers are sandwiched between clayey sediments. Due to vertical hydrautic conductivity contrasts, discrete hydrostatic heads define each zone.

The Sub-Floridan System, although primarily a confining sequence, does contain aquifers of regional significance. In the north-central portion of the panhandle, the aquifers that occur in this system are the southern extents of more prolific aquifers recognized as the Claiborne Aquifer and the Clayton Aquifer in southeast Alabama and southwest Georgia.

In summary, the subsurface characteristics of each system vary both laterally and with depth. The nature of the variability determines ground water availability or the degree of confinement for the respective system at any given location. Figure A-5 shows the occurrence and extent of the hydrogeologic systems found in the panhandle. Hydrogeologic features of each system within each ground water region and locational reference maps are presented in Appendices B through E.

#### Surficial Aquifer System

The Surficial Aquiter System is defined by the Ad Hoc Committee as the "permeable hydrogeologic unit contiguous with land surface that is comprised principally of unconsolidated clastic deposits." This system is mainly tound under unconfined conditions. However, locally, low-permeability beds may cause semi-confined conditions to exist within the deeper parts of the system. The lower limits of this sequence coincide with the top of laterally extensive and vertically persistent beds of much lower permeability (the Intermediate System). Within northwest Florida, the Surficial Aquiter System varies greatly both in thickness and character.

The Surficial Aquifer System changes from east to west across a transition zone trending from the eastern vicinity of Choctawhatchee Bay in Walton County, extending northeasterly through west-central Washington County, then following Holmes Creek where it divides Holmes County and Jackson County (Figure A-5). East of this transition zone, the Surficial Aquifer System is referred to as undifferentiated and is of relatively minor significance as a source of water, since it is relatively thin, finer grained, and exhibits lower permeability as compared to the area west of the transition. In many areas, the undifferentiated part of the Surficial Aquifer System is absent or highly discontinuous and, thus, is not an important source for ground water withdrawal. On the western side of the transition, the Surficial Aquifer System becomes thicker and contains a higher percentage of coarser-grained beds whose overall permeability is much greater than the corresponding unit to the east. In the western panhandle area, this system is regionally distinctive and is referred to as the Sand-and-Gravel Aquifer. It constitutes the major source of ground water in Escambia and most of Santa Rosa counties. In parts of Okaloosa and Walton counties, the Sand-and-Gravel Aquifer represents a viable supplemental source of ground water to the Floridan Aquifer System.

It should be noted that other hydrogeologic units can be contiguous with land surface and not be part of the Surficial Aquiter System. Commonly, the Intermediate System sediments contain the uppermost water-bearing zones within the system and may be relatively shallow but are confined and do not satisfy definition of the Surficial Aquifer System, which is primarily unconfined. Likewise, in areas where the overburden has been removed, the Floridan Aquifer System is tound under unconfined conditions. In some areas, weathered limestone residuum overlies the consolidated limestones of the Floridan Aquifer System. This residuum can be unsaturated, and the Floridan Aquifer System is tound under unconfined to semi-confined conditions. Again, this residuum is not part of the Surficial Aquifer System.

Surficial Aquiter System replaces terms such as water-table aquifer, non-artesian aquiter, shallow aquifer, and sand aquifer. Figure 1 correlates the Surficial Aquiter System to the stratigraphy within northwest Florida. In the panhandle, the Surficial Aquifer System is comprised of the uppermost permeable zones of the Miccosukee Formation, undifferentiated terrace and alluvial deposits, the Citronelle Formation, and those portions of the undifferentiated coarse clastics sufficiently permeable to be included in the basal Sandand-Gravel Aquiter. Figure A-5 shows the occurrence area for the Sand-and-Gravel Aquifer and (by inference) the undifferentiated Surficial Aquifer System.

#### Intermediate System

The Intermediate System is defined as all sediments that collectively retard the exchange of water between the overlying Surficial Aquifer System and the Floridan Aquifer System (Figure 1). In places where the Surficial Aquifer System is not present, the Infermediate System serves to retard movement of water from land surface to the Floridan Aquifer System. In certain paleokarst areas, the Floridan Aquifer System sequence has been completely removed and the intermediate System lies directly over the Sub-Floridan System sediments.

Sediments of the Intermediate System generally consist of fine-grained clastic deposits which, in some areas, are interlayered with carbonate beds or coarser-grained clastic sediments (Figure A-6). The interbedded nature of these deposits can result in water-bearing zones contained within the unit. These relatively minor aquifers exist under confined conditions. Due to their discontinuous and variable nature, these individual aquifers cannot be mapped over wide areas. Thus, the aquifers are collectively referred to as the intermediate aquifer regardless of whether one or many water-bearing zones are being discussed. The base of the Intermediate System is marked by a change from predominantly low- permeability clastic sediments to the underlying more permeable carbonate sequence. By definition, confining-bed material must lie between any intermediate aquifer and the underlying aquifer.

Intermediate System replaces terms such as upper confining bed, Pensacola Clay confining unit, and Hawtborn confining bed. Intermediate aquifer replaces terms such as secondary artesian aquifer(s), shallow artesian aquifer(s), Hawthorn aquifer, and water-bearing zones of the upper confining unit. Figure 1 correlates the Intermediate System to the stratigraphy within northwest Florida. Figure A-6 shows the areal extent and variability of stratigraphic units composing the Intermediate System.

#### Floridan Aquifer System

The Floridan Aquifer System consists of a persistent carbonate sequence that includes a variety of geologic tormations ranging in age from middle Miocene to Paleocene (Figures 1 and A-7). Within northwest Florida, the tormations display lateral and vertical variations in lithologic characteristics due to changes that occurred in the depositional environments. This variability results in wide permeability contrasts within the aquifer. In general, the Suwannee and Ocala limestones have the highest permeabilities, regardless of geographic area. As wells rarely tap the sediments underlying the Ocala Limestone, the permeability characteristics of these sediments are poorly understood. The younger portions of the system range from low to high permeability.

Near the middle portion of the panhandle, middle Eccene to Paleocene rocks change from relatively more clastic in the west to relatively more carbonate to the east. The significance of this change is that the sediments in the west function as a confining unit and are part of the Sub-Floridan System (Figure 1). To the east, contemporaneous deposits are carbonates and are hydraulically connected to the overlying younger carbonates. Thus, the thickness of the Floridan Aquifer System increases eastward across the panhandle (Figure 1).

In the westernmost portion of the panhandle, the Floridan Aquifer System is split vertically by a regional confining unit. The two parts are referred to as the upper limestone of the Floridan Aquifer System, which includes all or part of the Chickasawhay Formation, the Bruce Creek Limestone, and an undifferentiated Miocene limestone; and the lower limestone of the Floridan Aquifer System, which includes the Ocala Limestone (Figure 1). The confining unit separating the two portions is referred to as the Bucatunna Clay Confining Unit. Figure A-5 shows the extent of this unit. Where the unit pinches out to the east, the Floridan Aquifer System becomes one vertically undifferentiated unit. The Bucatunna Clay Confining Unit thickens to the southwest and thins to the north and east.

In the westermost panhandle, the hydrostratigraphy is further complicated by the fact that the Bruce Creek Limestone and the undifferentiated Miocene limestone can contain moderate amounts of clay (e.g. Marsh, 1966). Where these clayey intervals are contiguous with the Pensacola Clay lithostratigraphic unit, they are most appropriately included in the Intermediate System.

Where the Floridan Aquifer System is overlain by the Intermediate System, confined conditions typically prevail. For example, in the easternmost part of the panhandle, the Floridan Aquifer System can be covered with as much as 150 feet of confining bed material, which conteins Intermediate System aquifers. In this area the Floridan Aquifer System can have as much as 30 feet of unsaturated limestone. This is, in part, explained by extremely high transmissivity, which readily allows water to be moved downgradient within the aquifer, creating the unsaturated zone. If the Intermediate System is breached, as in karstic areas, the Floridan Aquifer System may be semi-confined to locally unconfined. In some karstic areas, the unsaturated zone can be filled to saturation during extended wet periods and actually create a condition whereby recharge is rejected and flow from the aquifer begins to pond, resulting in "ground water flooding." Where sediments composing the aquifer are near or at land surface, there is no overlying confinement and the aquifer contains water under unconfined conditions. In these areas, the Surficial Aquifer System and Intermediate System are usually absent.

The Floridan Aquifer System is present throughout northwest Florida. However, in the extreme western portion of the panhandle, the conditions are such that the aquifer Is not used as a ground water source. In Santa Rosa and Escambia counties mineralization steadily increases in a southwesterly direction in both the upper and lower Floridan Aquifer System. In these areas, the Sand-and-Gravel Aquifer is the primary source for ground water. In most of southern Okaloosa and Walton counties, the lower Floridan is highly mineralized and is not potable. In these counties, the upper limestone of the Floridan Aquiter System is the primary source for ground water, and supplemental sources are derived from the Sand-and-Gravel Aquifer.

For much of northwest Florida, the Floridan Aquifer System is the deepest active flow system. In the north-central portion of the panhandle, freshwater aquifers also exist within the Sub-Floridan System. The base of the Floridan Aquifer System forms a gradational contact with fine-grained clastic sediments of much lower permeability. The term Floridan Aquifer System replaces terms such as principal artesian formations, principal aquifer, principal artesian aquifer, Floridan aquifer, and Tertiary limestone aquifer system.

#### Sub-Floridan System

The Sub-Floridan System consists of low-permeability sediments that form the base of the Floridan Aquifer System. The Sub-Floridan System primarily functions as a confining unit and any water-bearing zones contained within are usually highly mineralized. An exception occurs in the Dougherty Karst Region where the Claiborne and Clayton aquifers of the Sub-Floridan System yield freshwater supplies. These aquifers represent the downdip extent of more prolific aquifers that occur to the north-northeast in Alabama and Georgia. The top of the Sub-Floridan System is commonly difficult to define due to the transitional character of permeability within middle Eocene to Paleocene sediments. There is no defined base of this unit within northwest Florida. Figure 1 correlates the Sub-Floridan System to the stratigraphic units occurring within northwest Florida.

#### **Ground Water Regions**

Geologic conditions vary greatly across northwest Florida. Consequently, water-bearing characteristics from one area to another are quite diverse. Geographic areas with similar qualities are present primarily because of regional geologic structures. Four hydrogeologic settings are defined within the Florida panhandle. Within each setting, water quality, water availability, recharge-discharge mechanisms, hydrostratigraphy, and vulnerability to contamination exhibit similar characteristics due to the influence of similar hydrogeologic conditions. Thus, each of the four settings is distinct. The four settings are referred to as the Woodville Karst Region, the Apalachicola Embayment Region, the Dougherty Karst Region, and the Western Panhandle Region. Figure A-3 shows the extent of these ground water regions. All but the Dougherty Karst Region have a near-coastal sub-region in which the ground water is highly influenced by the position of the freshwater/saltwater interface.

#### Woodville Karst Region

The Woodville Karst Region includes most of Leon and Wakulla counties and that portion of Jefferson County within the NWFWMD (Figure B-1). The area is characterized by a fairly thin to absent Surficial Aquifer System that is of minor water-bearing significance. The Surficial Aquifer System is not present in much of the Coastal Lowlands portion of the region. Beneath the Surficial System is the Intermediate System, which is also relatively thin to absent or breached by sinkholes. Where present, the Intermediate System functions primarily as a confining bed. However, in the highland portion of the region, the basal carbonates form minor water-bearing zones sometimes utilized for domestic supplies. Due to the leaky nature of the confining unit, the vulnerability of the underlying Floridan Aquifer System to contamination is high.

The Floridan Aquifer System consists of a sequence of carbonates which attains a thickness of over 2,000 feet within the region. Although the aquifer is quite thick, only the upper several hundred feet are utilized, due to high availability in this upper portion. Productivity of the aquifer is believed to decline below the Ocala Limestone section. In addition, ground water becomes increasingly more mineralized in deeper portions of the aquifer. Within the Woodville Karst Region recharge to the Floridan Aquifer System is generally high. The regional ground water flow path is toward the major discharge points, including the St. Marks and Wakulla rivers, Wakulla Springs, the Spring Creek area, and the Gulf of Mexico. The Sub-Floridan System confines the base of the Floridan Aquifer System flow system and functions exclusively as a confining bed within the Woodville Karst Region. Hydrogeologic and Hydrochemical features of the Woodville Karst Region are found in Appendix B.

#### **Apalachicola Embayment Region**

West of the Woodville Karst Region lies the Apalachicola Embayment Region (Figure C-1). This region encompasses small portions of western Leon and Wakulla counties, most of Gadsden and Liberty counties, and all of Gulf County. Also included are portions of Franklin, Calhoun and Bay counties. This region is characterized by a deeply-buried Floridan Aquifer System and a thick Intermediate System.

The Surficial Aquifer System in this region is variable in thickness, ranging from less than 20 feet to as much as 75 feet. The aquifer is of minor importance as a ground water source. The Intermediate System is a highly complex sequence of clays, silts, sands, and low-permeability carbonates. The Intermediate System is highly effective as a confining unit within the region, limiting the amount of recharge to the Floridan Aquifer System. Carbonate beds within the system provide minor sources of ground water for domestic supplies. The Intermediate System ranges in thickness from about 150 to 500 feet and is thickness along the axis of the Apalachicola Embayment. The axis of the embayment trends northeast to southwest from the Quincy area

through the Port St. Joe vicinity (Figure C-1). The Floridan Aquifer System lies more deeply buried along this axis, whereas, near the flanks, the limestone lies nearer the land surface.

Ground water recharge to the Floridan Aquifer System is low in the region due to the thickness of the Intermediate System. Therefore, extensive development of secondary porosity in the Floridan System does not occur. The flow system is relatively stagnant, which results in the presence of highly-mineralized water in the basal portion of the aquifer. This poor-quality water is not effectively flushed from the aquifer due to the low recharge volumes and long residence times.

The regional flow direction is southerly toward the Gulf of Mexico. In the northern and central portions of the region, the flow is toward the major rivers (the Apalachicola and Chipola rivers). Ground water availability is limited within the Apalachicola Embayment Region. Excessive water level declines can occur if the aquifer is overpumped. In addition, high discharge rates can cause mineralized water from below to invade the overlying freshwater zones. Although much of the water use is derived from ground water, the Apalachicola Embayment Region is the only region In which surface water is also used as a source of drinking water. The City of Quincy uses Quincy Creek as a water source, and Bay County withdraws from Deer Point Lake. St. Joe Paper Company uses water from a 23-mite-long canal which originates from the Chipola River. Historically, this region has had ground water withdrawal problems that have resulted in widespread cones of depression. Hydrogeologic and hydrochemical features of the Apalachicola Embayment Region are found in Appendix C.

#### **Dougherty Karst Region**

The Dougherty Karst Region lies north-northwest of the Apalachicola Embayment. The area included in this region are the northernmost portions of Calhoun and Bay counties, all of Jackson County, most of Holmes and Washington counties, and a small portion of northeastern Walton County (Figure D-1). This region is very similar to the Woodville Karst Region except that the Floridan Aquifer System is relatively thin. A regional structure referred to as the "Chattahoochee Arch" has influenced the deposition of sediments in this region (Figure A-8). The subsurface is further impacted by widespread karstic processes occurring within the area. The geology is such that the oldest unit crops out in the north, terminating against the structural high. Younger formations offlap and thicken to the south. The surface exposures of these offlapping sequences occur in a somewhat banded, crescent shape, and the eroslonal exposures have a highly irregular surface. A weathered residuum, which is the remains of younger formations, overlies most of the area. Paleosinks are especially abundant throughout the region. Wells penetrating these karst features sometimes encounter several hundred feet of unconsolidated clay and sand fill without penetrating limestone. In some cases, the sinks are plugged with clays or other low-permeability sediments which, instead of enhancing movement into the aguifer, actually inhibit flow.

The Floridan Aquifer System is the most important of the hydrogeologic systems and is the primary source of water in the Dougherty Karst Region. In the northern portions of the region, the aquifer is thin and only the Ocala Limestone is present. To the south, the aquifer thickens with the addition of the younger Marianna, Suwannee, and Chattahoochee formations to the sequence. The thickness of the aquifer ranges from less than 100 feet in the north to about 700 feet in the southern portion of the region. Due to the leaky nature of the confining unit caused by the karst features, much of the Floridan Aquifer System in the region exists under unconfined to semi-confined conditions. As in the Woodville Karst Region, the lack of an effective confining unit makes the Floridan Aquifer Systam highly vulnerable to contamination.

The Floridan Aquifer System exhibits both conduit and diffuse flow characteristics that result from fractures and a wide range of secondary porosity development. In some areas where the residuum is thin and the confining beds are either effectively breached or are absent, the upper portion of the carbonate sequence may be unsaturated. Flow within the Floridan Aquifer System moves toward the principal discharge areas

which include: Chattahoochee/Apalachicola River. Chipola River. Holmes Creek, Choctawhatchee River. and Econfina Creek (Figure A-2).

The Sub-Floridan System underlies the Floridan Aquifer System in the region. In parts of the Dougherty Karst Region, water-bearing beds within the system form minor aquifers of local importance. Water-bearing characteristics vary from north to south. Generally to the south-southwest, the unit is primarily a confining unit: to the south-southeast, sediments grade from clastic to carbonate; and farther to the east, sediments actually become part of the Floridan Aquifer System. In the northern portion of the region and extending into Alabama and southwest Georgia, beds within this unit form a secondary aquifer. Overall, ground water availability is not as good as in the overlying Floridan Aquifer System. Hydrogeologic and hydrochemical features of the Dougherty Karst Region are found in Appendix D.

#### Western Panhandle Region

The Western Panhandle Region is similar to the Apalachicola Embayment Region in that a thick, effective confining unit exists over a majority of the area and the Floridan Aquifer System is deeply buried. This region encompasses the far western panhandle counties of Walton, Okaloosa. Santa Rosa, and Escambia (Figure E-1). Within this region, the Surficial Aquifer System is referred to as the Sand-and-Gravel Aquifer (Figure A-5). This unit increases in thickness to the west and in Escambia County attains a thickness greater than 400 feet. In most of Santa Rosa County and all of Escambia County, the Sand-and-Gravel Aquifer is the primary source for potable ground water supplies.

The Sand-and-Gravel Aquifer is composed of admixtures of sand (ranging in size from fine to coarse). clay. silt, and gravel. Locally, where the clay. silt, and fine sand dominate, low-permeability zones exist and partially confine the underlying sands. These "confining zones" are highly discontinuous and lithologically variable. The aquifer essentially exists under leaky, confined conditions because of the leaky nature of the low-permeability zones. Due to proximity to land surface and the lithologic characteristics, the aquifer is highly vulnerable to contamination. The lack of a regionally-extensive confining unit exposes the entire aquifer to the impact of land-surface activities.

The Sand-and-Gravel Aquifer has been informally subdivided into three zones in Escambia County. The differentiation of zones to the east is not as pronounced and may not correspond to the Escambia County zonation. The uppermost zone is composed of primarily fine sands and is referred to as the surficial zone (SZ). Underlying this zone is the low-permeability zone (LPZ) which locally, due to the clay and silt content. tends to provide confined to semi-confined conditions. The main-producing zone (MPZ) is the lowermost zone and is characterized by highly-permeable coarse sand and gravel beds interspersed in places with fine sand and clayey-sand beds. The majority of water withdrawn from the aquifer in Escambia County is derived from the main-producing zone.

The Sand-and-Gravel Aquifer is recharged locally by infiltrating rainfall. Due to highly-permeable soils and the lack of effective confinement, the entire occurrence area for the aquifer is a recharge area. Flow directions are generally patterned from higher to lower topography. These flow patterns are locally influenced by streams and rivers which dissect the aquifer and serve as discharge boundaries. In coastal areas, the aquifer discharges to the bays or the Guif of Mexico.

In the Western Panhandle Region, the Intermediate System is a highly efficient confining unit limiting the exchange of waters between the Sand-and-Gravel Aquifer and Floridan Aquifer System. The Intermediate System is composed of thick beds of clays and other low-permeability sediments. Its thickness varies from 100 feet to over 1,000 feet. No significant water-bearing zones exist within the Intermediate System in the Western Panhandle Region (Figure A-5).

The Floridan Aquifer System within this western region is covered by a thick sequence of overburden. The aquifer's surface dips from 100 feet above sea level in the northeast to 1,400 feet below sea level in the southwestern portion of the region. Near the eastern extent of the Choctawhatchee Bay and continuing northwest and then northward through Okaloosa County, the Floridan Aquifer System is divided by a regionally-extensive confining bed known as the Bucatunna Clay Confining Unit (Figure A-5). In Escambia, Santa Rosa, Okaloosa, and southernmost Walton countles, this clay divides the aquiter into upper and lower limestone units (Figure 1). The upper limestones are made up of the Oligocene and Lower Miocene carbonates. The lower limestone portion is composed entirely of the Ocala Limestone. In much of the south-southwestern portion of the region, the lower limestone of the Floridan Aquifer System is highly mineralized. In southwestern Santa Rosa County and in southern Escambia County, the upper limestone part of the aquifer is also highly mineralized and not readily available as a drinking water source (Figure A-5). East of Santa Rosa County, the upper limestone of the Floridan Aquifer System is the primary source of ground water, and the Sand-and-Gravel Aquifer provides a supplemental source (Figure A-5).

Water availability from the Floridan Aquifer System in the Western Panhandle Region is moderate to low. Lowest-availability areas are adjacent to the coast. Availability increases to moderate inland. A regionally-extensive cone of depression is centered in the Ft. Walton Beach vicinity, due to over-development of the resource (Figure E-14). Water levels which were measured at 50 feet above land surface in the late 1940s have declined to nearly 120 feet below land surface near pumping centers. The regional flow direction of the Floridan has been impacted by this cone of depression and generally moves southerly toward the vicinity of Ft. Walton Beach. Hydrogeologic and hydrochemical features of the Western Panhandle Region are found in Appendix E.

#### CHAPTER III: GROUND WATER ISSUES

#### Water Availability

Ground water availability varies greatly throughout northwest Florida within each of the aquifers present in the panhandle. In addition, a given aquifer will vary both laterally and with depth in its ability to yield water. Site-specific factors combine to create aquifer yields that range from a few gallons per minute in a domestic well tapping the Surficial Aquifer System to the extremely high availability from the Floridan Aquifer System in Leon County.

#### Surficial Aquifer System

The availability of ground water from the Surficial Aquifer System across the panhandle generally increases from east to west, as a result of the presence of thicker beds of coarse-grained sediments in the west. The Surficial Aquifer System is relatively insignificant, in terms of water availability, within the Woodville and Dougherty Karst regions. This is true of much of the Apalachicola Embayment Region as well. However, in localized portions of the embayment region, the Surficial Aquifer System is sufficiently productive to be used as a source of supply. These areas are typically found along the coast, where as much as 100 feet of relatively coarse-grained sand and gravel may be present (e.g. coastal Bay County).

The Sand-and-Gravel Aquifer, which comprises the westernmost portion of the Surficial Aquifer System, exhibits the highest availability characteristics of this system. In the Western Panhandle Region, the Sand-and-Gravel Aquifer is a major water-bearing unit in Escambia and Santa Rosa counties. The availability and quality of ground water from the Sand-and-Gravel Aquifer within these two counties is much better than that of the underlying Floridan Aquifer System. Within Okaloosa and Walton counties, the Sand-and-Gravel Aquifer is considered a secondary source of ground water supplementing limited availability from the Floridan Aquifer System.

#### Fioridan Aquifer System

Some sense of the varying availability of ground water from the Fioridan Aquifer System can be obtained by examining spatial trends in aquifer transmissivity. Figure A-9 shows a generalized spatial distribution of Floridan Aquifer System transmissivity. Transmissivity is a measure of the ease with which water will move through porous media and is, thus, directly related to ground water availability. Low-transmissivity values (less than 5,000 feet squared per day (ft²/d)), correspond to more limited availability. In general, the areas with the lowest transmissivities are the Apalachicola Embayment Region, the Western Panhandle Region, and the coastal fringe. The highest values are found in the Dougherty Karst Region and the Woodville Karst Region.

In the vertical sense, the most prolific zones within the Floridan Aquifer System generally coincide with the Suwannee and Ocala limestone sections. Typically, those carbonate units that overlie the Suwannee and Ocala units (Bruce Creek Limestone, Chattahoochee Formation, St. Marks Formation) have lower water-yielding properties. In some areas, these overlying units contain substantial clay fractions, limiting yield. Yield in the generally-prolific Suwannee and Ocala carbonates is limited in areas where they contain mineralized water (the coastal fringe of the Woodville Karst Region, for example) or where significant cones of depression exist.

Overpumping the Floridan Aquifer System in several areas of the panhandle serves to further limit water availability. The area most significantly affected by excessive drawdown is the coastal portion of the western panhandle. In this area (from Navarre in the west to south Walton County in the east, and north onto Eglin AFB) the Floridan Aquifer System is differentiated into upper and lower units by the Bucatunna Clay Confining Unit. Due to poor water quality, the lower unit is not currently used for potable supply. The upper unit (having acceptable water quality) is heavily pumped and its potentiometric surface is substantially depressed (Figure A-10). Since pumping began, water levels in the center of the cone of depression have declined more than 150 feet. Water levels were at or below sea level over an area of 1,400 square miles in 1995. In addition, the Panama City/Panama City Beach and Port St. Joe areas have cones of depression, albeit smaller than the one centered in coastal Okaloosa and Walton counties.

The Okaloosa/Walton depressurization is of concern because non-potable water is known to exist in the upper Floridan Aquifer System on the western and eastern flanks of this feature. Further, poor-quality water is present at depth beneath all three potentiometric surface depressions. As long as the potentiometric surface remains substantially depressed in these coastal areas, the potential exists for poor-quality water to affect potable supply wells.

Figure A-11 shows general ground water availability trends for the Floridan Aquifer System. The figure relates availability to the 250 mg/L isochlor, existing cones of depression, aquifer transmissivity trends, and recharge areas. Figure A-11 also identifies areas susceptible to pumping-induced upconing of highly-mineralized water. These areas include the Apatachicola Embayment Region, the Western Panhandle Region, and the coastal fringe of the entire panhandle. Due to remoteness from mineralized ground water, current low pumping rates, relatively high recharge, and high transmissivity, the Dougherty and Woodville Karst regions generally have the highest ground water availability. The Floridan Aquifer System in the extreme western portion has virtually no potable ground water availability (without substantial treatment), due to the highly-mineralized water it contains.

#### Other Aquifers

Other aquifers found within northwest Florida (i.e. intermediate aquifers, Claiborne Aquifer, Clayton Aquifer) are considered minor water-producing zones. Limited yields with excessive pumping levels normally characterize these minor aquifers. The intermediate aquifer is most prevalent in the Apalachicola Embayment Region. It is frequently used as a domestic supply source in Bay, Gulf, and Gadsden counties and in the southern portions of Calhoun and Liberty counties. It is also used for domestic supply in the extreme southeast portion of the Western Panhandle Region. In coastal Bay and Gulf counties the intermediate aquifer is sufficiently productive to be used for public and industrial supply. Intermediate aquifer wells in these areas can produce as much as 300 gallons per minute.

In the extreme northern reaches of the Dougherty Karst Region, the Claiborne Aquifer is used. Public supply wells in Esto, Campbellton, Noma, Graceville, and Malone tap this aquifer. Elsewhere it is used for domestic and agricultural supply. The Clayton Aquifer, lying below the Claiborne, is infrequently used for water supply in Florida.

#### **Water Use Trends**

Several factors, including permanent and transient population levels, household income, land use, and climatic variability influence levels of water use in northwest Florida. These factors are dynamic, and some are subject to both predictable and unpredictable changes. Where demand is incompatible with resource availability, problems occur and water use must be modified to cope with resource limitations.

In northwest Florida, thermoelectric power generation is the single largest user of water resources. Since nearly all the water for this use originates from surface water sources, ground water impacts are minimal. In 1990, approximately 300 million gallons per day (Mgal/d) of fresh water was used for this purpose (Marella, 1992). This volume represents slightly less than half of the total freshwater use in the panhandle. A comparable amount of saline water is also withdrawn for power generation. There has been a decrease of about 40 percent in the thermoelectric water use between 1975 and 1990 (NWFWMD, 1994). It is anticipated that the current demands represent a stabilization in use; significant increases are not expected. Future demands for this use will probably not exceed historic highs.

Public water supply (160 Mgal/d in 1990) represents the second largest demand on water resources; about 23 percent of total freshwater usage (Marella, 1992). Use increased by about 60 percent between 1975 and 1990 (NWFWMD, 1994). Growth of service areas and increases in water use to meet population demands are expected in the future. Urban centers and heavily-populated coastal regions are expected to have the greatest increases. Seventy-five percent of the water used for public water supplies is from ground water.

Currently, about half of the water used for industry is ground water. Industrial water usage declined significantly between 1975 and 1990. Much of the 40 percent decline can be attributed to conservation practices implemented by industrial users. This decrease in use follows trends seen elsewhere in the state. It is anticipated, however, that future declines will not be significant and use will align at current levels. These levels represent about 15 percent of total freshwater use in the NWFWMD (Marella, 1992).

Agricultural irrigation has experienced the most significant increase in the recent past; increasing about 450 percent between 1975 and 1990 (NWFWMD, 1994). Currently, this category accounts for about ten percent of freshwater use. Water for this use is mostly derived from ground water. Future increases in this classification of water use are anticipated.

Rural water use represents less than five percent of total freshwater use. Over the years, this category has been relatively static, and its proportion of total use is not anticipated to change significantly in the future.

Figure A-12 presents the total ground water use per county as of 1990. It is believed that current water use remains within the ranges specified in this figure. Leon and Escambia counties represent the largest ground water users within northwest Florida.

#### Susceptibility to Contamination

Given sufficient time, all aquifer systems in all portions of the panhandle are "susceptible" to anthropogenic contamination. Susceptibility to contamination is the outcome of processes that occur in both the unsaturated and saturated portions of a given geologic medium. What defines some aquifers (and portions of aquifers) as more susceptible is when the time required to move contaminants from land surface to a withdrawal well is relatively short. This time (referred to as the time-of-travel) is a function of the length of the flow path along which contaminants move and the average contaminant velocity along that path. Typically, it is the sum of times-of-travel associated with transport through both unsaturated and saturated media. "Relatively short" is somewhat subjective; it refers to time scales of importance to humans and is, typically, no longer than a decade or two.

Regardless of whether the medium is saturated or unsaturated, the time-of-travel is influenced by the hydraulic conductivity of the geologic medium along the relevant flow path and the flow path length. Low hydraulic conductivity materials provide increased resistance to water movement and, in turn, decrease the average contaminant velocity and increase the associated time-of-travel (for a given hydraulic gradient). Increased flow path lengths have correspondingly longer times-of travel (for a given contaminant velocity).

The Surficial Aquifer System is universally susceptible to contamination. This derives from two factors. First, the flow path length from land surface to the top of the aquifer (the water table) is short. Second, the system is frequently minimally confined. Through much of the panhandle, the depth to the water table is on the order of 20 to 40 feet. Rarely is this distance more than 60 feet; in many areas it is ten feet or less. Given such short distances, it is obvious that the Surficial Aquiter System is susceptible to contamination, in all but those instances where the geologic media in the unsaturated zone have extremely low hydraulic conductivity.

The vulnerability of the Sand-and-Gravel Aquifer in Escambia County is typical of the Surficial Aquifer System in general and of particular significance. A long history of urban, commercial and industrial land use in the southern half of the county has resulted in numerous instances of ground water contamination. Ground water has been affected by inorganic fartilizer manufacturing, wood preservation, landfilling, leaking underground storage tanks and uncontrolled solvent releases, particularly, drycleaning solvents. Throughout urbanized Pensacola, a large number of public supply wells have been adversely affected by various contaminants (principally solvents, hydrocarbon derivatives and pesticides). Costs associated with remediating this contamination have been significant. In terms of the number of people who have been affected, or who could potentially be affected, the contamination problems in southern Escambia County are the most significant in the panhandle.

For the Floridan Aquifer System, areas most susceptible to ground water contamination generally coincide with the Woodville and Dougherty Karst regions. These areas are susceptible because the Floridan Aquifer System is at or near land surface, and bocause karstic and alluvial erosional processes have removed some (or all) of the overlying confining unit. The net effect of these processes is that times-of-travel through the materials overlying the Floridan Aquifer System are shortened. An example of susceptibility within the Woodville Karst Region is the experience of the City of Tallahassee. Since 1988, seven wells operated by the City have been affected by drycleaning solvents to the point that remedial actions were required.

Elsewhere, the Floridan Aquifer System, being better confined, is relatively less susceptible. This derives primarily from the fact that times-of-travel through regional confining units are beyond time scales of immediate relevance to humans. Whereas the hydraulic gradient may be such that contaminants (if present) would eventually migrate through the confining unit, the time required is too long to have an impact on human perceptions of priorities.

#### Saltwater Encroachment

The Fioridan Aquifer System throughout coastal portions of the panhandle is, to a greater or lesser extent, susceptible to saltwater intrusion. This results from the fact that the system is, to varying degrees, hydraulically connected to the Gulf of Mexico. Further, the Gulf is the ultimate discharge point for ground waters moving through the system. Over time, fresh water moving through the discharge area and the seaward-lying salt water have come into a state of quasi-equilibrium. The amount of energy contained in the freshwater portion of the flow system dictates the position of the saltwater interface at any given point. The present interface position probably represents a state of equilibrium that took millennia to reach. Recent human perturbations (in the form of pumping) threaten to disrupt this equilibrium, and to move the position of the freshwater/saltwater interface.

Regional water-level declines (due to pumpage) can develop and exist for many years without a significant change in water quality. In general, it takes decades for large-scale changes in water quality to occur. Typically, a well which taps a deeper portion of the aquifer will show signs of saltwater movement earlier than will a well open to shallower intervals. Once water quality has deteriorated, even if pumpage is discontinued or reduced, water quality problems persist. Water quality does not recover as quickly as do water levels. Should saltwater intrusion occur, it will take many years (in the absence of pumping) for the aquifer to return to pre-existing geochemical conditions.

If ground water resources in an area are overdeveloped, and if poor water quality occurs at depth, there is the potential for the freshwater portion of the aquifer to be adversely affected. In this instance, saline degradation occurs by the process of upconing. Upconing is the upward movement of poor quality, highly-mineralized water from lower portions of the aquifer in response to the reduction in hydraulic head associated with pumping. Initially, upconing is a local-scale problem, affecting a well or a group of wells. Continued pumpage may result in a significant reduction in the availability of fresh water.

#### Woodville Karst Region

In the Woodville Karst Region, the potential for saltwater encroachment is high because the outcrop area for the Floridan Aquifer System exists at the coastline. Additionally, the coastline and the near inland vicinity are a natural discharge area, where several first-magnitude springs discharge over 400 million gallons per day. This discharge, along with the exposure of the carbonate sequence beneath saline surface water bodies, is the reason why the saltwater front lies close to the coastline. If intensive ground water development occurs in the coastal section of the Woodville Karst Region, there is a high potential for saltwater encroachment. The problems associated with saltwater encroachment are expected to increase as population growth and coastal development create a greater demand for ground water in coastal Franklin, Wakulla and Jefferson counties.

#### **Apalachicola Embayment Region**

In the Apalachicola Embayment Region, highly-mineralized waters occur within the Floridan Aquifer System throughout the region. Typically, these waters lie in the deeper portions of the aquifer. Overly deep wells are susceptible to upconing. From a resource standpoint, these upconing episodes may not have a long-term impact on the freshwater resources of the aquifer. If the water quality is poor, it generally will not be suitable for its intended use. Either the wall is not used or the pumpage is reduced to limit water-quality impacts.

Water demand in the Apalachicola Embayment Region is relatively low, and the need to exploit ground water resources to a point where upconing is a problem has not occurred (except on the basis of individual wells). Surface water supplies and low volume wells tapping the upper portion of the Floridan Aquifer System are sufficient to meet current demand. However, in recent years, irrigation water use has increased in an area with limited ground water availability (central Gadsden County). The result is higher demand on selected surface streams to provide irrigation water. As surface waters in this area are near (or at) their capacity to provide irrigation water, ground water is seen as a source of supplemental water. Given its limited availability, even relatively low to moderate ground water use in this area has the potential to significantly impact the resource.

Along the coastline, the saltwater front is located several miles offshore for most of the region. However, in the eastern Bay County, the front has a closer landward extent. Wells tapping the Floridan Aquifer System on the Tyndall AFB (Figure 2) encounter ground water with higher chloride concentrations than wells tapping the same zones to the east or west.

#### **Dougherty Karst Region**

The Dougherty Karst Region as a whole is not susceptible to saline intrusion processes since there are no coastal areas in the region. With the exception of the vicinity of the Choctawhatchee River, the entire Floridan Aquifer System contains fresh water. Along some reaches near the river, saline, connate water is present in the Floridan Aquifer System. In these areas, the potential for upconing exists and deeply-penetrating wells may yield unacceptable water quality.

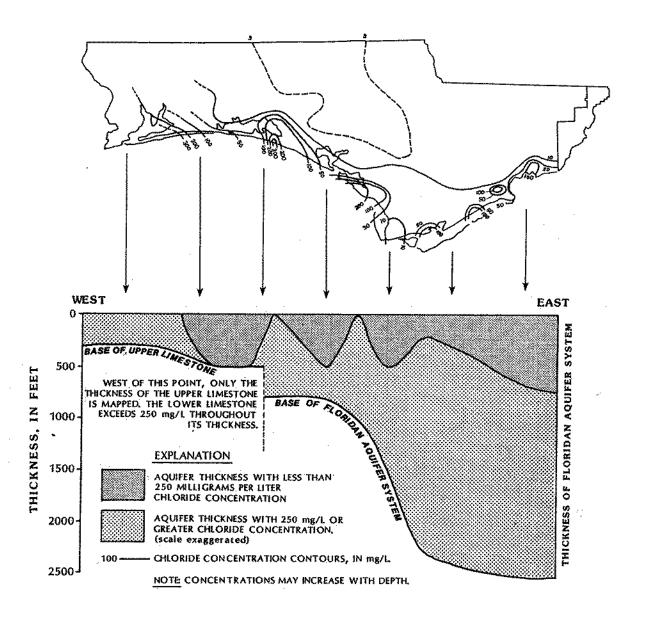


Figure 2. Profile of the Floridan Aquifer System and Ground Water Chloride Concentrations Along the Coast of Northwest Florida.

#### Western Panhandle Region

In the Western Panhandle Region, the coastal portion of Okaloosa and Walton counties has experienced water level declines approaching 150 feet. As water levels decline, the threat for migration of highly-mineralized water into the freshwater portion of the upper Floridan Aquifer System increases. To date, no significant encroachment is believed to have occurred, but it must be recognized that water levels decline much more rapidly than the interface can move. The re-establishment of chemical equilibrium in response to water level changes may take decades.

Near the eastern end of Choctawhatchee Bay, the upper portion of the undifferentiated Floridan Aquifer System contains water which exceeds the drinking water standard for chloride (Figure 2). Two aspects of the local hydrogeology likely account for this naturally-occurring phenomenon. First, the Bucatunna Clay Confining Unit becomes extremely thin; further east it is absent. Second, the Intermediate System thins and becomes more permeable in this region. Wells tapping the Floridan Aquifer System in this area have higher chloride concentrations than wells tapping the same depths to the east or west. Figure 3 shows the conceptual relationship of fresh water, the zone of dispersion, and the saltwater front within the Floridan Aquifer System in the Western Panhandle Region.

#### Interstate Ground Water Relationships

Contrary to popular folklore, the water conteined in any part of the ground water systems underlying northwest Florida comes from rain that has fallen less than 75 miles away. The actual movement of water within the various aquifers, however, may take from a few days to many thousands of years. Thus, ground water within northwest Florida is influenced by localized conditions. Since a distance of 75 miles may place locations contributing recharge in Alabama and Georgia, interstate ground water relationships have relevance to the water resources of northwest Florida.

#### Surficial and Intermediate Aquifer Systems

The Surficial Aquifer System (including the Sand-and-Gravel Aquifer) displays highly localized recharge characteristics. For example, rain felling on a hilltop recharges the Surficial Aquifer System and the ground water flows downgradient to discharge into a stream at the foot of the hill. For the Surficial Aquifer System, the recharge and discharge areas are almost always in close proximity. The Surficial Aquifer System is so locally influenced that there is virtually no out-of-stete contribution, except in the immediate vicinity of state lines. The same conditions hold for the intermediate aquifers(s), where present, and for associated contamination issues. What happens in Alabama and Georgia does not significantly impact waters within the Surficial Aquifer System and intermediate aquifer(s) in northwest Florida.

#### Floridan Aquifer System

Being a regional flow system, the Floridan Aquifer System is more susceptible to out-of-state impacts than either the Surficial Aquifer System or the Intermediate System. In the western panhandle (Jackson to Escambia counties), that portion of Alabama north of the state line to the updip limit of the aquifer is part of the recharge area. The updip limit, which lies at distances from 10 to 30 miles north of the state line, represents the northernmost occurrence of the Floridan Aquifer System in Alabama. Therefore, ground water impacts from interstate activities are limited to activities occurring within this area.

The updip limit of the Floridan Aquifer System extends east into Georgia as well. Here, the limit extends as far as 100 miles north of the state line. Lying along the Flint and Chattahoochee rivers in southwest Georgia is an area of karst topography known as the Dougherty Plain. The Marianna Lowlands are the southern

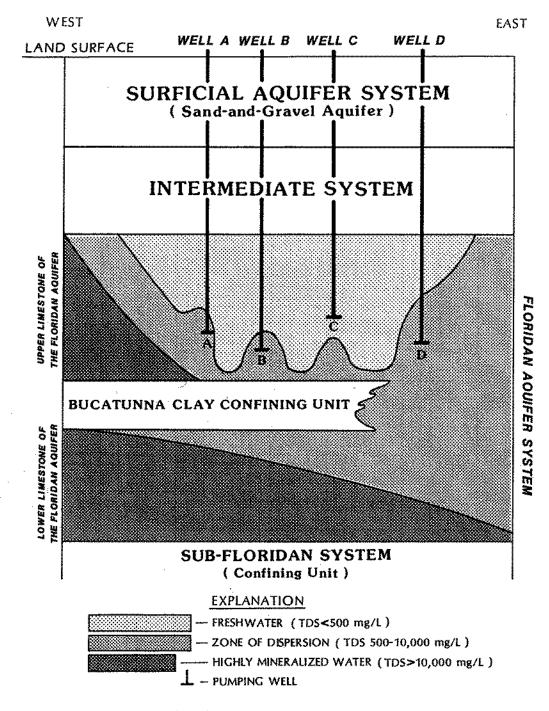


Figure 3. Conceptual Freshwater-Saltwater Relationships in the Coastal Portion of the Western Panhandle Region.

extent of this physiographic region. The Dougherty Plain has a similar hydrogeologic setting to that found in the Dougherty Karst Region in northwest Florida. The aquifer is exposed at land surface or is near land surface throughout much of southwest Georgia. Karstic and erosional processes have destroyed the competency of the regional confining unit. As a consequence, the confining unit ranges from being absent to very leaky and recharge rates are influenced accordingly. Given the topography, soil characteristics and ground water availability, agricultural activity is Intense on the Dougherty Plain.

Throughout the Dougherty Plain, surface streams are well connected hydraulically to the Floridan Aquifer System. Floridan Aquifer System discharge comprises the baseflow of many streams, particularly the larger ones. This well-developed stream/aquifer hydraulic connection sets the stage for significant interstate water resource impacts. Numerical ground water model application (Torak and McDowell, 1996) demonstrated that as much as 60 percent of the ground water pumped in the Dougherty Plain is water that would have otherwise discharged to surface streams. Since these streams ultimately flow into Florida, reductions in streamflow in southwest Georgia reduce streamflow in northwest Florida. This, in turn, has some impact on Apalachicola Bay, a regionally-significant surface water resource reliant on freshwater inputs to maintain its biological productivity.

#### **Abandoned Wells**

The abandonment of wells is one of the most significant water-resource problems occurring in northwest Florida. There are so many abandoned wells within northwest Florida that they will never be fully accounted for. Unfortunately, there are a number of ways in which abandoned wells can contribute to ground water contamination. As water distribution systems expand and provide service to areas that previously utilized private wells, these private wells are generally left unused. These wells generally fall into a state of disrepair and often are covered and forgotten. As land uses change, these abandoned wells are usually destroyed in the land-clearing and preparation process.

If an old subdivision that had one well per lot is rezoned as an industrial park, as many as 100 abandoned walls could exist. If not plugged properly, these wells could act as conduits to funnel contamination into an underlying drinking water supply. It is not uncommon for old abandoned wells to be used as drains or dumping receptacles for motor oil, septage, and an array of other contaminants. There is an undoubtedly significent, but unknown, number of abandoned wells in northwest Florida. Most of which could potentially act as conduits for transporting pollutants into drinking water supplies. Many will never be accounted for or properly abandoned.

#### Deep Well Injection

Deep well injection is currently used for disposal of industrial waste at two sites in northwest Florida. The larger system is maintained by the Monsanto Chemical Company at a site in Escambia County adjacent to the Escambia River (approximately seven miles north of Escambia Bay). The other site is maintained by Cytec Industries Inc. and is located in Santa Rosa County on the northeast shore of Escambia Bay. The Monsanto injection facility has been in operation since 1963 and currently has three injection wells. The Cytec Industries facility has been operational since 1975 and has one injection well. Historically, the volume of waste injected at the Monsanto site has been three to four times greater than the volume at Cytec Industries. Both facilities are strictly monitored and operated under the Department of Environmental Protection, Underground Injection Control Permitting Program.

Both facilities inject industrial waste into the lower limestone of the Flondan Aquifer System. In the vicinity of the injection facilities, the natural quality of water in the injection zone is too saline for potable use. Chloride concentrations prior to injection ranged from 6,000 to 8,000 mg/L in the lower Flondan Aquifer System (Foster and Goolsby, 1972). The drinking water standard for chloride is 250 mg/L.

The injection zone is located about 75 miles south of the recharge area for the lower limestone unit and approximately 100 miles north of the presumed discharge area underlying the Gulf of Mexico. The injection zone is overlain by the Bucatunna Clay Confining Unit, which separates the upper and lower limestone units of the Floridan Aquifer System in this area. The confining unit is described as massive, dense waxy clay with admixed sand. The Bucatunna Clay prevents the vertical migration of the injected waste into the overlying unit. In the vicinity of the injection sites, the overlying upper limestone unit contains otheride concentrations in excess of 250 mg/L. Additionally, there is about 500 feet of confining unit material separating the Floridan System from the Sand-and-Gravel Aquifer, the primary source of drinking water. Thus, the injection zone is isolated from the potable ground water by two massive, regionally-extensive confining units and the entire thickness of the upper Floridan Aquifer System (greater than 200 feet). To date, after 33 years of operation, no leakage has been detected into the upper limestone unit. Impacts by the waste injection practices on potable water sources are considered unlikely, based on current operations and conditions.

#### **BIBLIOGRAPHY**

- Allen, T.W. and Wagner, J.R., 1984. Hydrogeologic Evaluation of the Southwest Tallahassee Area: Northwest Florida Water Management District, Technical File Report 84-1, 22 p.
- Allen, T.W., 1987, Hydrogeology of the Holmes, Jackson, and Washington Counties Area, Florida: Florida State University, M.S. Thesis, 183 p.
- Barksdale, J.D., 1988, Results of an Aquifer Test on the Floridan Aquifer in the Quincy Vicinity, Northwest Florida: Northwest Florida Water Management District, Technical File Notes, 27 p.
- Barr, D.E. and Pratt. T.R., 1981, Results of Aquifer Test and Estimated Drawdowns in the Floridan Aquifer, Northern Gulf County, Northwest Florida: Northwest Florida Water Management District, Technical File Report 81-1, 38 p.
- Barr. D.E. and Wagner, J.R., 1981, Reconnaissance of the Ground Water Resources of Southwestern Bay County: Northwest Florida Water Management District, Technical File Report 81-8, 28 p.
- Barr, D.E., Maristany, A. and Kwader, T., 1981, Water Resources of Southern Okaloosa and Walton Counties, Northwest Florida – Summary of Investigation: Northwest Florida Water Management District, Water Resources Assessment 81-1, 41 p.
- Barr, D.E. and Pratt. T.R.. 1981, Aquifer Characteristics and Water Supply Potential of the Sand-and-Gravel Aquifer, Gulf Breeze, Santa Rosa County, Preliminary Report: Northwest Florida Water Management District, Technical File Report 81-5.
- Barr, D.E., Wilkins, K.T. and Barton, D.L.. 1983, Evaluation of Minimum Package Sewage Treatment Plant Set Back Line of Selected Coastal Soils in West Florida: Northwest Florida Water Management District, Water Resources Special Report 83-9, 71 p.
- Barr. D.E., Hayes, L.R. and Kwader, T., 1985, Hydrology of the Southern Parts of Okaloosa and Walton Countles, Northwest Florida, with Special Emphasis on the Upper Limestone of the Floridan Aquifer: U.S. Geological Survey, Water-Resources Investigations Report 84-4305, 66 p.
- Barr, D.E. and Bowman, E., 1985, Results of Groundwater Nutrient Monitoring at Wastewater Percolation Ponds in Destin, Florida: Northwest Florida Water Management District, Technical File Report 85-1, 24 p.
- Barr, D.E., 1982, Review of General Hydrogeology of South Central Jackson County, Northwest Florida: Northwest Florida Water Management District, Technical File Report 82-10.
- Barr, D.E., 1983, Ground Water Conditions in the Vicinity of Choctawhatchee Bay, Northwest Florida: Northwest Florida Water Management District, 46 p.
- Barraclough, J.T. and Marsh, O.T., 1962. Aquifers and Quality of Ground Water Along the Gulf Coast of Western Florida: Florida Bureau of Geology, Report of Investigations 29, 28 p.
- Barraclough, J.T., 1966, Waste Injection into Deep Limestone in Northwestern Florida: Groundwater Journal, Technical Division, National Water Well Association, Vol. 4, No. 1, pp. 22-24.

- Barraclough, J.T., 1967, Ground Water Features in Escambia and Santa Rosa Counties, Florida: Florida Geological Survey, Map Series No. 26, 1 sheet.
- Bartel. R.L. and Barksdale, J.D., 1985, Hydrogeologic Assessment of Solid Waste Landfills in Northwest Florida: Northwest Florida Water Management District. Water Resources Special Report 85-1, 103 p.
- Bartel, R.L., 1986. Hydrogeology and Contaminant Movement at Selected Solid Waste Landfills in Northwest Florida: Northwest Florida Water Management District. Water Resources Special Report 86-2, 119 p.
- Bennison, A.P. (Compiler), 1975, Geological Highway Map of the Southeastern Region: American Association of Petroleum Geologists. U.S. Geological Highway Map Series, Map 9, 1 sheet.
- Benoit, A.T., Johnson, J.L., Rains, L., Songer, E.F. and O'Rourke, P.L., 1992, Characterization of Karst Development in Leon County, Florida for the Delineation of Wellhead Protection Areas: Northwest Florida Water Management District, Water Resources Special Report 92-8, 83 p.
- Berndt, M.P., 1990, Sources and Distribution of Nitrate in Ground Water at a Farmed Field Irrigated with Sewage Treatment-Plant Effluent, Tallahassee, Florida: U.S. Geological Survey, Water-Resources Investigations Report 90-4006, 33 p.
- Berndt, M.P., 1996, Ground-Water Quality Assessment of the Georgia-Florida Coastal Plain Study Unit— Analysis of Available Information on Nutrients, 1972-92: U.S. Geological Survey, Water-Resources Investigations Report 95-4039, 39 p.
- Berndt, M.P. and Katz, B.G., 1992, Hydrochemistry of the Surficial and Intermediate Aquifer Systems in Florida: U.S. Geological Survey, Water-Resources Investigations Report 91-4186, 24 p.
- Bielby, C., 1987, 1985 Annual Water Use Survey: Northwest Florida Water Management District, Program Development Series 87-1, 107 p.
- Black, A.P. and Brown, E., 1951, Chemical Character of Florida's Water 1951: State Board of Conservation, Water Survey and Research Paper No. 6, 119 p.
- Black, A.P., Brown, E. and Pearce, J.M. 1953. Saltwater Intrusion In Florida: State Board of Conservation, Water Survey and Research Paper No. 9, 38 p.
- Bolling, S., 1982, Neogene Stratigraphy of Gulf County, Florida: Florida State University, M.S. Thesis, 146 p.
- Brooks, H.K., 1981, Guide to the Physiographic Divisions of Florida: University of Florida, Florida Cooperative Extension Service, Institute of Food and Agricultural Sciences, 12 p., 1 plate.
- Busen, K.L., Wilson, J.M. and Merchant, E.R., 1984, K & K Grocery, Holmes County: Florida Department of Environmental Regulation, Ground Water Investigation Report No. 84-18, 29 p.
- Busen, K.L., Wilson, J.M. and Merchant, E.R., 1985, Groundwater Investigation Agricultural Research Center, Santa Rosa County: Florida Department of Environmental Regulation, Ground Water Investigation Report No. 85-04, 108 p.
- Bush, P.W., 1982. Predevelopment Flow in the Tertiary Limestone Aquifer, Southeastern United States; A Regional Analysis from Digital Modeling: U.S. Geological Survey, Water-Resources Investigations Report 82-905, 41 p.

- Bush. P.W. and Johnston, R.H., 1988. Ground Water Hydraulics. Regional Flow, and Ground Water Development of the Floridan Aquifer System in Florida and in Parts of Georgia. South Carolina. and Alabama: U.S. Geological Survey, Professional Paper 1403-C. 80 p.
- Caldwell, B.E., 1988. Aquifer Test Results for an Intermediate Aquifer In the Howard Creek Vicinity. Southeastern Gulf County: Northwest Florida Water Management District, Technical File Notes. 21 p.
- Callahan, J.T., 1964. The Yield of Sedimentary Aquifers of the Coastal Plain of the Southeast River Basins: U.S. Geological Survey, Water-Supply Paper 1669-W. 56 p.
- Causey, L.V. and Leve. G.W.. 1976, Thickness of the Potable Water Zone in the Floridan Aquifer: Florida Bureau of Geology, Map Series No. 74. 1 sheet.
- Cederstrom, D.J., Boswell, E.H. and Tower, G.R., 1979. Summary Appraisals of the Nation's Ground Water Resources – South Atlantic – Gulf Region: U.S. Geological Survey. Professional Paper 813-O. 35 p.
- CH2M Hill, 1985, Field and Laboratory Investigations to Determine the Behavior of Ethylene Dibromide (EDB) in Soil and Ground Water in Florida – Final Report – Malone Site: CH2M Hill, Tampa. Florida, Florida Department of Environmental Regulation Contract No. 004.
- Chen. C.S.. 1965. The Regional Lithostratigraphic Analysis of Paleocene and Eocene Rocks of Florida: Florida Geological Survey. Bulletin No. 45. 105 p.
- Clark, M.R. and Martin, W.A., Jr., 1985, Dubose Oil Products. Escambia County: Florida Department of Environmental Regulation. Groundwater Investigation Report No. 85-08, 171 p.
- Clark, M.R., Glasscock, J.W. and Wiegand, G.E., 1987a, Escambia County Utilities Authority Well Field Contamination – Downtown Pensacola, Escambia: Florida Department of Environmental Regulation, Groundwater Investigation Report No. 87-07, 109 p.
- Clark, M.R., Glasscock, J.W. and Weigand, G.E., 1987b, Escambia County Utilities Authority Ninth Avenue Well Contamination. Escambia County: Florida Department of Environmental Regulation, Groundwater Investigation Report No. 87-07, 109 p.
- Clark, M.W. and Schmidt, W. 1982. Shallow Stratigraphy of Okaloosa County and Vicinity, Florida: Florida: Bureau of Geology, Report of Investigations No. 92. 51 p.
- Clemens, L.A., Dalton, J.B. and Fendick, R.D., 1987, Ambient Ground Water Quality in Northwest Florida. Part 1: Groundwater Sampling and Analysis: Northwest Florida Water Management District, Water Resources Special Report 87-1, 103 p.
- Clemens, L.A.. 1988. Ambient Ground Water Quality in Northwest Florida, Part II: A Case Study In Regional Groundwater Monitoring – Wakulla Springs, Wakulla County. Florida: Northwest Florida Water Management District, Water Resources Special Report 88-1. 25 p.
- Coe. C.J.. 1979. Geology of the Plio-Pleistocene Sediments in Escambia and Santa Rosa Counties, Florida: Florida State University, M.S. Thesis. 115 p.
- Coffin. J.E., 1982, Summary of Ground Water and Surface Water Data for City of Pensacola and Escambia County, Florida: U.S. Geological Survey Open-File Report 82-361, 31 p.

- Cohen, L.. 1977. A Uranium Disequilibrium Study of the Submarine Springs of Spring Creek. Florida: Florida State University. M.S. Thesis. 51 p.
- Cole, W.S.. 1945. Stratigraphic and Paleontologic Studies of Wells in Florida No. 4: Florida Geological Survey. Geological Bulletin No. 28, 160 p.
- Collins. W.D. and Howard. C.S.. 1927. Chemical Character of Waters of Florida: In Contributions to the Hydrology of the United States, U.S. Geological Survey, Water Supply Paper 596, U.S. Government Printing Office, Washington, D.C., pp. 177-232.
- Cooke, C.W., 1945, Geology of Florida: Florida Geological Survey, Bulletin No. 29, 339 p.
- Copeland, R., Scott, T.M.: Lloyd, J.M. and Maddox, G.L.: 1991. Florida's Ground Water Quality Monitoring Program. Hydrogeologic Framework: Florida Geologic Survey. Special Publication No. 32. 97 p.
- Crandall, C.A. and Berndt, M.P.. 1996. Water Quality of Surficial Aquifers in the Georgia-Florida Coastal Plain: U.S. Geological Survey, Water-Resources Investigations Report 95-4269. 28 p.
- Davis, H., 1996, Hydrogeologic Investigation and Simulation of Ground-Water Flow in the Upper Floridan Aquifer of North-Central Florida and Southwestern Georgia and Delineation of Contributing Areas for Selected City of Tallahassee. Florida, Water-Supply Wells: U.S. Geological Survey, Water-Resources Investigations Report 95-4296, 56 p.
- Dysart. J.E., Pascale, C.A. Trapp. H.. Jr. and others, 1977, Water Resources Inventory of Northwest Florida: U.S. Geological Survey, Water-Resources Investigations Report 77-84, 113 p.
- Ehrlich, G.G., Gadsy, E.M., Pascale, C.A. and Vecchioli, J., 1979. Chemical Changes in an Industrial Waste Liquid During Post-Injection Movement in a Limestone Aquifer, Pensacola, Florida: Ground Water, Vol. 17, No. 6, pp. 562-573.
- Elder, J.F., Hunn, J.D. and Calhoun, C.W., 1985. Wastewater Application by Spray Irrigation on a Fleid Southeast of Tallahassee. Florida – Effects on Ground Water Quality and Quantity, 1980-82: U.S. Geological Survey, Water-Resources Investigations Report 85-4006. 41 p.
- Environmental Science and Engineering, Inc., 1987a, Preliminary Contamination Assessment for Marianna Alromotive. Marianna. Florida: Florida Department of Environmental Regulation – ESE No. 86-535-0400-2140.
- Environmental Science and Engineering. Inc., 1987b, Preliminary Contamination Assessment for S & S Flying Service. Marianna, Florida: Florida Department of Environmental Regulation -- ESE No. 86-535-0400-2140.
- Faulkner, G.L. and Pascale, C.A., 1975, Monitoring Regional Effects of High Pressure Injection of Industrial Wastewater In a Limestone Aquifer: Ground Water. Vol. 13, No. 2, pp. 197-208.
- Ferguson, G.E., Lingham, C.W., Love, S.K. and Vernon, R.O., 1947. Springs of Florida: Florida Geological Survey, Bulletin 31, 198 p.
- Fernald, E.A. and Patton. D.J. (Editors). 1984. Water Resources Atlas of Florida: Florida State University, 291 p.
- Foster, J.B. and Pascale. C.A.. 1971. Selected Water Resource Records for Okaloosa County and Adjacent Areas: Florida Bureau of Geology, Information Circular 76, 95 p.

- Foster, J.B. and Goolsby, D.A., 1972. Construction of Waste-Injection Monitor Wells Near Pensacola, Florida: Florida Bureau of Geology, Information Circular No. 74, 34 p.
- Foster, J.B., 1972, Guide to Users of Ground Water in Bay County, Florida: Florida Bureau of Geology, Map Series No. 46, 1 sheet.
- Franks, B.J. and Irwin, G.A., 1980, Chemical, Physical and Radiological Quality of Selected Public Water Supplies in Florida, January–May 1979: U.S. Geological Survey, Water-Resources Investigations Report 80-13, 183 p.
- Franks, B.J. and Irwin, G.A., 1981, Chemical, Physical and Radiological Quality of Selected Public Water Supplies in Florida, February-April 1980: U.S. Geological Survey, Water-Resources Investigations Report 81-31, 59 p.
- Franks, B.J., Editor, 1982, Aquifers of Florida: U.S. Geological Survey Open-File Report 82-255, 4 sheets.
- Goolsby, D.A., 1971, Hydrogeochemical Effects of Injecting Wastes into a Limestone Aquifer Near Pensacola, Florida: Ground Water, Vol. 9, No. 1, pp. 13-19.
- Goolsby, D.A., 1972, Geochemical Effects and Movement of Injected Industrial Waste in a Limestone Aquifer, in Cook, T.D., Ed., Underground Waste Management and Environmental Implications: American Association of Petroleum Geologists, Mem. 18, pp. 355-368.
- Grubbs, J.W., 1995a. Evaluation of Ground-water Flow and Hydrologic Budget for Lake Five-0, A Seepage Lake in Northwestern Florida: U.S. Geological Survey, Water-Resources Investigations Report 94-4145, 42 p.
- Grubbs, J.W., 1995b, Ground-Water Recharge in Escambia and Santa Rosa Countles, Florida: U.S. Geological Survey, Water-Resources Investigations Report 94-4179, 2 sheets.
- Gulf Power Company, 1975. Caryville Steam Plant-Site Certification Application April 1975: Volumes 1,2,3.
- Gunter, H. and Ponton, G.M., 1931, Need for Conservation and Protection of Our Water Supply with Special Reference to Waters from the Ocala Limestone: In Florida Geological Survey, 22<sup>nd</sup> Annual Report, pp. 43-51.
- Hardee, J.W., Richards, C.J., Roaza, H.P., Milla, K.A., Knight, J. and Pratt, T.R., 1996, Potentiometric Surface of the Floridan Aquifer System in Northwest Florida, June/July 1995: Northwest Florida Water Management District, Map Series 96-1, 1 plate.
- Hayes, L.R. and Barr, D.E., 1983, Hydrology of the Sand-and-Gravel Aquifer, Southern Okaloosa and Walton Counties: U.S. Geological Survey, Water-Resources Investigations Report 82-4110, 43 p.
- Healy, H.G., 1962, Piezometric Surface and Areas of Artesian Flow of the Floridan Aquifer in Florida, July 6-17, 1961: Florida Bureau of Geology, Map Series No. 4, 1 sheet.
- Healy, H.G., 1970, Water Levels in Artesian and Nonartesian Aquifers of Florida, 1965-66: Florida Bureau of Geology, Information Circular No. 61, 55 p.
- Healy, H.G., 1971, Water Levels in Artesian and Nonartesian Aquifers of Florida, 1967-68: Florida Bureau of Geology, Information Circular No. 68, 61 p.
- Healy, H.G., 1972a, Water Levels in Artesian and Nonartesian Aquifers of Florida, 1969-70: Florida Bureau of Geology, Information Circular 73, 61 p.

- Healy, H.G., 1972b, Public Water Supplies of Selected Municipalities in Florida, 1970: Florida Bureau of Geology, Information Circular No. 81, 213 p.
- Healy, H.G., 1974a, Water Levels in Artesian and Nonartesian Aquifers of Florida, 1971-72: Florida Bureau of Geology, Information Circular No. 85, 94 p.
- Healy, H.G., 1974b, The Observation-Well Network of the U.S. Geological Survey in Florida: Florida Bureau of Geology, Map Series No. 65, 1 sheet.
- Healy, H.G., 1975a, Potentiometric Surface and Areas of Artesian Flow of the Floridan Aquifer in Florida, May 1974: Florida Bureau of Geology, Map Series No. 73, 1 sheet.
- Healy, H.G., 1975b, Terraces and Shorelines of Florida Bureau of Geology, Map Series No. 71, 1 sheet.
- Healy, H.G., 1977, Public Water Supplies of Selected Municipalities in Florida, 1975: U.S. Geological Survey, Water-Resources Investigations Report 77-53, 309 p.
- Healy, H.G., 1978, Appraisal of Uncontrolled Flowing Artesian Wells in Florida: U.S. Geological Survey, Water-Resources Investigations Report 78-95, 26 p.
- Healy, H.G., 1981, Estimated Pumpage from Groundwater Sources for Public Sources and Rural Domestic Use in Florida, 1977: Florida Bureau of Geology, Map Series No. 102, 1 sheet.
- Healy, H.G. and Hunn, J.D., 1984, Occurrence of Beds of Low Hydraulic Conductivity in Surficial Deposits of Florida: U.S. Geological Survey, Water-Resources Investigations Report 84-4210, 1 sheet.
- Heath, R.C. and Clark, W.E., 1951, Potential Yield of Ground Water on the Fair Point Peninsula, Santa Rosa County, Florida: Florida Geological Survey, Report of Investigations No. 7, pp. 1-56.
- Heath, R.C., 1954, Results of Groundwater Studies on the Western End of Fair Point Peninsula, Santa Rosa County, Florida: U.S. Geological Survey, Open-File Report 54005.
- Heath, R.C. and Conover, C.S., 1981, Hydrologic Almanac of Florida: U.S. Geological Survey, Open-File Report 81-1107, 239 p.
- Hendry, C.W., Jr. and Sproul, C.R., 1966, Geology and Ground-Water Resources of Leon County, Florida: Florida Geological Survey, Bulletin No. 47, 178 p.
- Hicks, R.W., Martin, W. A., Jr. and Stodghill, A.M., 1986, Old City of Tallahassee Landfill (AKA: Airport Landfill) and Springhill Dump, Leon County: Florida Department of Environmental Regulation, Groundwater Investigation Report No. 86-18, 140 p.
- Hicks, R.W., Martin, W.A., Jr. and Stodghill, A.M., 1988, Escambia Treating Company Creosote Pond, Escambia County: Florida Department of Environmental Regulation, Groundwater Investigation Report No. 88-03, 162 p.
- Huddlestun, P.F., 1976, The Neogene Stratigraphy of the Central Florida Panhandle: Florida State University, Doctorate Dissertation, 203 p.
- Huddlestun, P.F., 1988, A Revision of the Lithostratigraphic Units of the Coastal Plain of Georgia, the Miocene through Holocene: Georgia Geologic Survey, Bulletin 104, 162 p.

- Huddlestun, P.F., 1993, A Revision of the Lithostratigraphic Units of the Coastal Plain of Georgia, the Oligocene: Georgia Geologic Survey, Bulletin 105, 152 p.
- Hull, R.W. and Martin, J.B., 1978, Data on Subsurface Storage of Liquid Waste Near Pensacola, Florida, 1963-1980: U.S. Geological Survey, Open-File Report 82-689, 179 p.
- Hull, R.W. and Irwin, G.A., 1979, Quality of Untreated Water for Public Supplies in Florida with Reference to the National Primary Drinking Water Regulations: Florida Bureau of Geology, Map Series No. 91, 1 sheet.
- Hyde, L.W., 1965, Principal Aquifers in Florida: Florida Bureau of Geology, Map Series No. 16, Revised, 1 sheet.
- Irwin, G.A. and Healy, H.G., 1978, Chemical and Physical Quality of Selected Public Water Supplies in Florida, August-September 1976: U.S. Geological Survey, Water-Resources Investigations Report 78-21, 199 p.
- Irwin, G.A. and Hull, R.W., 1979, Chemical, Physical and Radiological Quality of Selected Public Water Supplies in Florida, November 1977 – February 1978: U.S. Geological Survey, Water-Resources Investigations Report 79-50, 169 p.
- Jacob, C.E. and Cooper, H.H., Jr., 1940. Report on the Groundwater Resources of the Pensacola Area in Escambia County, Florida: U.S. Geological Survey, Open-File Report 400001, 85 p.
- Johnson, J.L., Wagner, J.R. and Bright, J.E., 1991, Quality of Stormwater Runoff Which Recharges the Floridan Aquifer System through Drainage Wells in Altha, Florida: Northwest Florida Water Management District, Water Resources Special Report 91-9, 46 p.
- Johnson, R.A. (Compiler), 1986, Shallow Stratigraphic Core Tests on File at the Florida Geological Survey; Florida Geological Survey, Information Circular No. 103, 431 p.
- Johnston, R.H., Krause, R.E., Meyer, F.W., Ryder, P.D., Tibbals, C.H. and Hunn, J.D., 1980, Estimated Potentiometric Surface for the Tertiary Limestone Aquifer System, Southeastern United States Prior to Development: U.S. Geological Survey, Open-File Report 80-406, 1 sheet.
- Johnston, R.H., Healy, H.G. and Hayes, L.R., 1981, Potentiometric Surface of the Tertiary Limestone Aquifer System, Southeastern United States, May 1980: U.S. Geological Survey, Open-File Report 81-486. 1 sheet.
- Katz, B.G., 1992, Hydrochemistry of the Upper Floridan Aquifer, Florida: U.S. Geological Survey, Water-Resources Investigations Report 91-4196, 37 p.
- Kennedy, L.R., 1982, Rainfall Summary for the Northwest Florida Water Management District: Northwest Florida Water Management District, Water Resources Special Report 82-3, 55 p.
- Knapp, M.S., 1978, Environmental Geology Series, Valdosta Sheet. Florida Bureau of Geology, Map Series No. 88, 1 sheet.
- Korosy, M.G., 1984, Groundwater Flow Patterns as Delineated by Uranium Isotope Distribution in the Ochlockonee River Area, Southwest Georgia and Northwest Florida: Florida State University, M.S. Thesis, 179 p.

- Kranzer, B.S., 1983, Water Use in the Northwest Florida Water Management District An Examination of Current and Past Use: Northwest Florida Water Management District, Water Resources Special Report 83-8, 47 p.
- Kwader. T. and Schmidt, W., 1978, Top of the Floridan Aquifer of Northwest Florida: Bureau of Geology, Map Series No. 86, 1 sheet.
- Kwader, T., Fisk, D. and Wagner, J.R., 1980, Availability of Potable Ground Water In the Peninsular Area of Santa Rosa County, Florida: Northwest Florida Water Management District, Technical File Report 80-2, 13 p.
- Kwader, T., 1979, Groundwater Flow in a Limestone Aquifer System of Northwest Florida Using Uranium U-234/U-238 Disequilibrium Analysis: Florida State University, M.S. Thesis, 103 p.
- Kwader, T., 1982, Interpretation of Borehole Geophysical Logs in Shallow Carbonate Environments and Their Application to Groundwater Resources Investigations: Northwest Florida Water Management District, Water Resources Assessment 83-1, 322 p.
- Leach, S.D., 1978, Freshwater Use in Florida, 1975: Florida Bureau of Geology, Map Series No. 87, 1 sheet.
- Leach, S.D., 1978, Source, Use and Disposition of Water in Florida, 1975: U.S. Geological Survey, Water-Resources Investigations Report 78-17, 90 p.
- Leach, S.D. and Healy, H.G., 1980, Estimated Water Use in Florida, 1977: U.S. Geological Survey, Water-Resources Investigations Report 79-112, 76 p.
- Leach, S.D., 1982, Estimated Water Use in Florida, 1980: Florida Bureau of Geology, Map Series No. 103, 1 sheet.
- Leach, S.D., 1983, Source, Use and Disposition of Water in Florida, 1980. U.S. Geological Survey, Water-Resources Investigations Report 82-4090, 337 p.
- Leach, S.D., 1984, Projected Public Supply and Rural (self-supplied) Water Use in Florida Through Year 2020: Florida Bureau of Geology, Map Series No. 108, 1 sheet.
- Maddox, G.L., Lloyd, J.M., Scott, T.M., Upchurch, S.B. and Copeland, R., 1992, Florida's Ground Water Quality Monitoring Program, Background Hydrogeochemistry: Florida Geological Survey, Special Publication No. 34, 364 p.
- Marella, R.L., 1992, Water Withdrawals, Use, and Trends in Florida, 1990, U.S. Geological Survey, Water-Resources Investigations Report 92-4140, 38 p.
- Marsh, O.T., 1966, Geology of Escambia and Santa Rosa Counties, Western Florida Panhandle: Florida Geological Survey, Bulletin 46, 140 p.
- Maslia, M.L. and Hayes, L.R., 1988, Hydrogeology and Simulated Effects of Groundwater Development of the Fioridan Aquifer System, Southwest Georgia, Northwest Florida, and Southernmost Alabama: U.S. Geological Survey, Professional Paper 1403-H, 71 p.
- Matson, C.G. and Sanford, S., 1913, Geology and Groundwaters of Florida: U.S. Geological Survey, Water-Supply Paper 319, 445 p.

- Mattraw, H.C. and Franks. B.J.. 1984, Movement and Fate of Creosote Waste in Ground Water, Pensacola. Florida: U.S. Geological Survey, Open-File Report 84-466, 93 p.
- Merritt, M.L., 1984, Digital Simulation of the Regional Effects of Subsurface Injection of Liquid Waste near Pensacola, Florida: U.S. Geological Survey, Water-Resources Investigations Report 84-4042, 71 p.
- Miller, J.A., 1979, Potential Subsurface Zones for Liquid Waste Storage in Florida: Florida Bureau of Geology, Map Series No. 94, 1 sheet.
- Miller, J.A., 1982a, Geology and Configuration of the Base of the Tertiary Limestone Aquifer System, Southeastern United States: U.S. Geological Survey, Open-File Report 81-1176, 1 sheet.
- Miller, J.A., 1982b, Configuration of the Base of the Upper Permeable Zone of the Tertiary Limestone Aquifer System, Southeastern United States: U.S. Geological Survey, Open-File Report 81-1177, 1 sheet
- Miller, J.A., 1982c. Thickness of the Upper Permeable Zone of the Tertiary Limestone System, Southeastern United States: U.S. Geological Survey, Open-File Report 81-1179, 1 sheet.
- Miller, J.A., 1982d. Thickness of the Tertiary Limestone Aquifer System, Southeastern United States: U.S. Geolegical Survey, Open-File Report 81-1124, 1 sheet.
- Miller, J.A., 1982e, Geology and Configuration of the Top of the Tertiary Limestone Aquifer System, Southeastern United States: U.S. Geological Survey, Open-File Report 81-1178, 1 sheet.
- Miller, J.A. 1986, Hydrogeologic Framework of the Floridan Aquifer System in Florida and in Parts of Georgia, Alabama and South Carolina: U.S. Geological Survey, Professional Paper 1403-B, 33 plates, 91 p.
- Moore, W.E., 1955, Geology of Jackson County, Florida: Florida Geological Survey, Bulletin 37, 101 p.
- Mossom, S., 1926, A Review of the Structure and Stratigraphy of Florida: Florida Geological Survey, 17th Annual Report, pp. 171-268.
- Musgrove, R.H., Barraclough, J.T. and Marsh, O.T., 1961, Interim Report on the Water Resources of Escambia and Santa Rosa Counties, Florida: Florida Geological Survey, Information Circular No. 30, 89 p.
- Musgrove, R.H., Toler, L.G., and Foster, J.B., 1964, Hydrology of the Deadeniog Area in Southeastern Washington County, Florida, With Reference to a Recreation Plan: U.S. Geological Survey, Open-File Report 64001, 30 p.
- Musgrove, R.H., Barraclough, J.T. and Grantham, R.G., 1965, Water Resources of Escambia and Santa Rosa Counties, Florida: Florida Geological Survey, Report of Investigations No. 40, 102 p.
- Musgrove. R.H., Foster, J.B. and Toler, L.G., 1965, Water Resources of the Econfina Creek Basin Area in Northwest Florida: Florida Bureau of Geology. Report of Investigations No. 41, 51 p.
- Musgrove, R.H., Barraclough, J.T. and Grantham, R.G., 1966, Water Resources Records of Escambia and Santa Rosa Counties, Florida: Florida Geological Survey, Information Circular No. 50., 106 p.
- Musgrove, R.H., Foster, J.B. and Toler, L.G., 1968, Water Resource Records of the Econfina Creek Basin Area, Florida: Florida Geological Survey, Information Circular No. 57, 127 p.

- Northwest Florida Water Management District, 1981, Public Water Supply Systems In the Coastal Areas of Escambia, Santa Rosa, Bay, Okaloosa and Walton Counties: Northwest Florida Water Management District, Water Resources Special Report 81-3, 177 p.
- Northwest Florida Water Management District, 1994, District Water Management Plan, 252 p.
- Oglesby, W.R., Windham, S.R. and Yon, J.W., Jr., 1972, Environmental Geology and Hydrology, Tallahassee Area, Florida: Florida Bureau of Geology, Special Publication 16, 61 p.
- Olsen, S.J., 1958, The Wakulla Cave: Natural History, Vol. LXVII. No. 7, pp. 396-403.
- Pascale, C.A., Essig, C.F., Jr. and Herring, R.R., 1972, Records of Hydrologic Data, Walton County, Florida: Florida Bureau of Geology, Information Circular 78, 103 p.
- Pascale, C.A., 1974, Water Resources of Walton County, Florida: Florida Bureau of Geology, Report of Investigations No. 76, 65 p.
- Pascale, C.A., 1975a, Estimated Yield of Freshwater Wells in Florida: Florida Bureau of Geology, Map Series No. 70, 1 sheet.
- Pascala, C.A., 1975b, Hydrogeologic Data Collected During the Construction of Deep Well Waste-Injection System, Santa Rosa County. Florida: U.S. Geological Survey, Open-File Report FL-75011.
- Pascale, C.A., 1976, Construction and Testiog of Two Waste-Injection Monitor Wells in Northwest Florida: U.S. Geological Survey, Water-Resources Investigations Report 76-1, 42 p.
- Pascale, C.A. and Martin, J.B., 1977, Hydrologic Monitoring of a Waste-Injection Well near Milton, Florida. June 1975 - December 1976: U.S. Geological Survey, Open-File Report 77-368, 46 p.
- Pascale, C.A. and Martin, J.B., 1978, Hydrologic Monitoring of a Deep-Well Waste-Injection System near Pensacola, Florida. March 1970 – March 1977: U.S. Geological Survey, Water-Resources Investigations Report 78-27, 61 p.
- Pascale, C.A., Wagner, J.R. and Sohm, J.E., 1978, Hydrologic, Geologic, and Water-Quality Data, Ochlockonee River Basin Area, Florida: U.S. Geological Survey, Water-Resources Investigations Report 78-97, 515 p.
- Pascale, C.A. and Wagner, J.R., 1982, Water Resources of the Ochlockonee River Area, Northwest Florida: U.S. Geological Survey, Open-Flie Report 81-1121, 114 p.
- Phelps. G.G., 1978, Chemical Quality of Water Used for Municipal Supply in Florida, 1975; Florida Bureau of Geology, Map Series No. 82, 1 sheet.
- Pratt, T.R. and Barr, D.E., 1982, Availability and Quality of Water from the Sand-and-Gravel Aquifer in Southern Santa Rosa County, Florida: Northwest Florida Water Management District, Water Resources Special Report 82-1, 99 p.
- Pratt, T.R., Richards, C.J., Roaza, H.P. and Mayes, T.A. 1995, FlorIdan Aquifer System Water Level Trends: Northwest Florida Water Management District, Map Series 95-2, 1 plate.
- Pratt, T.R., Milla, K.A., Clemens, L.A. and Roaza, H., 1996, Analysis of Ground Water Availability from the Floridan Aquifer in Southern Walton County, Florida: Northwest Florida Water Management District, Water Resources Special Report 96-2, 62 p.

- Pride, R.W., 1970. Estimated Water Use in Florida, 1965: Florida Bureau of Geology, Map Series No. 36, 1 sheet.
- Pride, R.W., 1973, Estimated Use of Water in Florida, 1970: Florida Bureau of Geology, Information Circular No. 83, 31 p.
- Pruitt, J.B., Elder, J.F. and Johnson, i.K., 1988. Effects of Treated Municipal Effluent Irrigation on Ground Water Beneath Sprayfields, Tallahassee, Florida: U.S. Geological Survey, Water-Resources Investigations Report 88-4092, 35 p.
- Puri, H.S., 1953. Contributions to the Study of the Miocene of the Florida Panhandle: Florida Geological Survey, Bulletin No. 36, 345 p.
- Puri, H.S., 1957. Stratigraphy and Zonation of the Ocala Group: Florida Geological Survey, Bulletin No. 38, 248 p.
- Puri, H.S. and Vernon, R.O., 1964. Summary of the Geology of Florida and a Guidebook to the Classic Exposures: Florida Geological Survey, Special Publication 5 (Revised), 312 p.
- Richards, C.J. and Dalton, J.B., 1987, Availability of Ground Water at Selected Sites in Gadsden and Leon Countles, Northwest Florida: Northwest Florida Water Management District, Water Resources Special Report 87-2, 113 p.
- Richards, C.J., 1993. Historical Water Use and Projected Demands for Southeastern Santa Rosa County: Northwest Florida Water Management District, Water Resources Technical File Report 93-1, 33 p.
- Richards, C.J., 1993, Preliminary Hydraulic Assessment of the Walton, Okaloosa, Santa Rosa Regional Utility Authority's Western Sub-Regional Well Fleld: Northwest Florida Water Management District, Water Resources Special Report 93-1, 82 p.
- Roaza, H.P., Pratt, T.R. and Moore, W.B., 1989, Hydrogeology and Nonpoint Source Contamination of Ground Water by Ethylene Dibromide in Northeast Jackson County, FlorIda: Northwest FlorIda Water Management District, Water Resources Special Report 89-5, 96 p.
- Roaza, H.P., Pratt, T.R., Richards, C.J., Johnson, J.L. and Wagner, J.R., 1991, Conceptual Model of the Sand-and-Gravel Aquifer, Escambia County, Florida: Northwest Florida Water Management District, Water Resources Special Report 91-6, 117 p.
- Roaza, H.P., Pratt, T.R. and Richards, C.J., 1993, Numerical Modeling of Ground Water Flow and Contaminant Transport in the Sand-And-Gravel Aquifer, Escambia County, Florida: Northwest Florida Water Management District, Water Resources Special Report 93-4, 92 p.
- Roaza, H., Richards, C.J. and Pratt, T.R., 1996, Analysis of Ground Water Availability in the Cordova Park Area, Southeastern Escambia County, Florida: Northwest Florida Water Management District, Technical File Report 96-2, 29 p.
- Rosenau, J.C., Faulkner, G.L., Hendry, C.W., Jr. and Hulf, R.W., 1977. Springs of Florida: Florida Bureau of Geology, Bulletin No. 31 (Revised), 461 p.
- Rosenau, J.C. and Meadows, P.E., 1977, Potentiometric Surface of the Floridan Aquifer in the Northwest Florida Water Management District, May 1976: U.S. Geological Survey, Open-File Report 77-2, 1 sheet.

- Rosenau, J.C. and Milner, R.S.. 1981. Potentiometric Surface of the Floridan Aquifer in the Northwest Florida Water Management District, May 1980: U.S. Geological Survey. Open-File Report 81-205, 1 sheet.
- Rosenau, J.C. and Meadows, P.E., 1986, Potentiometric Surface of the Floridan Aquifer System in the Northwest Florida Water Management District, May 1985: U.S. Geological Survey, Open-File Report 86-4183, 1 sheet.
- Rupert, F.R. and Spencer, S., 1988, Geology of Wakulla County, Florida: Florida Geological Survey, Bulletin No. 60, 46 p.
- Rupert, F.R. and Arthur, J.D., 1990. The Geology and Geomorphology of Florida's Coastal Marshes: Florida Geological Survey, Open-File Report 34, 13p.
- Rupert, F.R., 1990, Geology of Gadsden County, Florida: Florida Geological Survey, Bulletin No. 62, 61 p.
- Rupert, F.R., 1990. Geomorphology and Geology of Calhoun County, Florida: Florida Geological Survey, Open-File Report 32, 7 p.
- Rupert, F.R., 1991, The Geomorphology and Geology of Liberty County, Florida: Florida Geological Survey, Open File Report 43, 9 p.
- Schmidt, W. and Coe, C., 1978, Regional Structure and Stratigraphy of the Limestone Outcrop Belt in the Florida Panhandle: Florida Bureau of Geology, Report of Investigations No. 86, 25 p.
- Schmidt, W. and Clark, M.W., 1980, Geology of Bay County, Florida: Florida Bureau of Geology, Bulletin 57, 96 p.
- Schmidt, W., 1978, Environmental Geology Series Pensacola Sheet: Florida Bureau of Geology, Map Series No. 78, 1 sheet.
- Schmidt, W., 1979, Environmental Geology Series Tallahassee Sheet: Florida Bureau of Geology, Map Series No. 90, 1 sheet.
- Schmidt, W., 1984. Neogene Stratigraphy and Geologic History of the Apalachicola Embayment, Florida: Florida Bureau of Geology, Bulletin No. 58, 146 p.
- Scott, T.M., 1988, The Lithostratigraphy of the Hawthorn Group (Miccene) of Florida: Florida Geological Survey Bulletin No. 59, 148 p.
- Seaber, P.R. and Williams, O.O., 1985, Index of Groundwater Quality Data for Florida: U.S. Geological Survey, Open-File Report 85-177, 478 p.
- Sellards, E.H. and Gunter, H., 1912, The Underground Water Supply of West-Central and West Florida: Florida Geological Survey, 4th Annual Report, pp. 80-155.
- Sellards, E.H., 1917, Geology Between the Ochlockonee and Aucilla Rivers in Florida: Florida Geological Survey, Annual Report No. 9, pp. 85-139.
- Sellards, E.H. and Gunter, H. 1918. Geology Between the Apalachicola and Ochlockonee Rivers in Florida: Florida Geological Survey, Annual Reports No. 10-11, pp. 9-56.

- Shampine, W.J., 1965a, Hardness of Water from the Upper Part of the Floridan Aquifer in Florida: Florida Bureau of Geology, Map Series No. 13, 1 sheet.
- Shampine, W.J., 1965b, Chloride Concentration In Water from the Upper Part of the Floridan Aquifer in Florida: Florida Bureau of Geology, Map Series No. 12, 1 sheet.
- Slack, L.J., 1975, Hydrologic Environment Effects of Sprayed Sewage Effluent, Tallahassee, Florida: U.S. Geological Survey, Water-Resources Investigations Report 55-75, 73 p.
- Southeastern Geological Society Ad Hoc Committee on Florida Hydrostratigraphic Unit Definition, 1986, Hydrogeological Units of Florida; Florida Geological Survey Special Publication No. 28, 8 p.
- Spechler, R.M., 1983, Estimated Irrigation Water Use in Florida, 1980: Florida Bureau of Geology, Map Series No. 106, 1 sheet.
- Sprinkle, C.L., 1982a, Chloride Concentration in Water from the Upper Permeable Zone of the Tertiary Limestone Aquifer System, Southeastern United States: U.S. Geological Survey, Open-File Report 81-1103, 1 sheet.
- Sprinkle, C.L., 1982b, Dissolved-Solids Concentrations in Water from the Upper Permeable Zone of the Tertiary Limestone Aquifer System, Southeastern United States: U.S. Geological Survey, Open-File Report 82-94, 1 sheet.
- Sprinkle, C.L., 1982c. Sulfate Concentration in Water from the Upper Permeable Zone of the Tertiary Limestone Aquifer System, Southeastern United States: U.S. Geological Survey, Open-File Report 81-1101, 1 sheet.
- Sprinkle, C.L., 1982d, Total Hardness of Water from the Upper Permeable Zone of the Tertiary Limestone Aquifer System, Southeastern United States: U.S. Geological Survey, Open-File Report 81-1102, 1 sheet.
- Sprinkle, C.L., 1989, Geochemistry of the Floridan Aquifer System in Florida and parts of Georgia, South Carolina, and Alabama: U.S. Geological Survey, Professional Paper 1403-I, 105 p.
- Stewart, J.W., 1980, Areas of Natural Recharge to the Floridan Aquifer in Florida: Florida Bureau of Geology, Map Series No. 98, 1 sheet.
- Stodghill, A.M., Hicks, R.W. and Martin, W.A., Jr., 1987, Redman's Bag-N-Drag (AKA: Milligan Grocery), Okaloosa County: Florida Department of Environmental Regulation, Bureau of Groundwater Protection, Groundwater Investigation Report No. 87-05, 60 p.
- Stringfield, V.T. and LeGrand, H.E., 1966, Hydrology of Limestone Terranes in the Coastal Plain of the Southeastern United States: Geological Society of America, New York, Special Papers No. 93, 46 p.
- Stringfield, V.T., 1966, Artesian Water in Tertiary Limestone in the Southeastern States: U.S. Geological Survey, Professional Paper 517, 226 p.
- Toler, L.G. and Shampine, W.J., 1965, Quality of Water from the Floridan Aquifer in the Econfina Creek Basin Area, Florida, 1962: Florida Geological Survey, Map Series No. 10, 1 sheet.
- Toler, L.G., 1966, Fluoride Content of Water from the Floridan Aquifer in Northwestern Florida: Florida Geological Survey, Map Series No. 23, 1 sheet.

- Torak, L.J. and McDowell, R.J., 1996, Ground-water Resources of the Lower Apalachicola-Chattahoochee-Flint River Basin in Parts of Alabama, Florida, and Georgia-Subarea 4 of the Apalachicola-Chattahoochee-Flint and Alabama-Coosa-Tallapoosa River Basins: U.S. Geological Survey, Open-File Report 95-321, 145 p.
- Trapp, H., Jr., Pascale, C.A. and Foster, J.B., 1977, Water Resources of Okaloosa County and Adjacent Areas, Florida: U.S. Geological Survey, Water-Resources Investigations Report 77-9, 83 p.
- Trapp, H., Jr. and Geiger, L.H., 1986, Three-Dimensional Steady-State Simulation of Flow in the Sand-and-Gravel Aquifer, Southern Escambia County, Florida: U.S. Geological Survey, Water-Resources Investigations Report 85-4278, 149 p.
- Trapp, H., Jr., 1972, Availability of Ground Water for Public Water Supply in the Pensacola Area, Florida Interim Report, June 1971: U.S. Geological Survey, Open-File Report FL72002, 56 p.
- Trapp, H., Jr., 1973, Availability of Ground Water for Public-Water Supply in Central and Southern Escambia County, Florida – Interim Report, July 1973: U.S. Geological Survey, Open-File Report FL72029, 40 p.
- Trapp, H., Jr., 1975, Hydrology of the Sand-and-Gravel Aquifer in Central and Southern Escambia County, Florida – Preliminary Report – November 1973: U.S. Geological Survey, Open-File Report FL74027, 35 p.
- Trapp, H., Jr., 1977, Exploratory Water Well, St. George Island, Florida: U.S. Geological Survey, Open-File Report 77-652, 33 p.
- Trapp, H., Jr., 1978, Preliminary Hydrologic Budget of the Sand-and-Gravel Aquifer Under Unstressed Conditions, With a Section on Water Quality Monitoring, Pensacola, Florida: U.S. Geological Survey, Water-Resources Investigations Report 77-96, 57 p.
- Troutman, D.E., Gadsy, E.M., Goerlich, D.F. and Ehrlich, G.G., 1984, Phenolic Contamination in the Sandand-Gravel Aquifer from a Surface Impoundment of Wood Treated Wastes, Pensacola, Florida: U.S. Geological Survey, Water-Resources Investigations Report 84-4230, 36 p.
- U.S. Geological Survey, Ground Water Levels in the United States Southeastern States: Reports as follows: 1956-58, Water-Supply Paper 1538; 1959-63, WSP 1803; 1964-68 WSP 1978; 1969-73, WSP 2171; 1974, WSP 2165.
- U.S. Geological Survey, Water Levels and Artesian Pressures in Observation Wells in the United States: Annual Reports as follows: 1942, Water Supply Paper 907; 1946, WSP 1072; 1947, WSP 1097; 1948, WSP 1127; 1949, WSP 1157; 1950, WSP 1166; 1951, WSP 1192; 1952, WSP 1222; 1953, WSP 1266; 1954, WSP 1322; 1955, WSP 1405.
- U.S. Geological Survey, Water Resources Data for Florida, Water Year 1975, v. 1, Northern Florida: Water Data Report FL 75-1.
- U.S. Geological Survey, Water Resources Data for Florida, Wafer Year 1976, v. 4, Northwest Florida: Water Data Report FL 76-4.
- U.S. Geological Survey, Water Resources Data for Florida, Water Year 1977, v. 4, Northwest Florida: Water Data Report FL 77-4.
- U.S. Geological Survey, Water Resources Data for Florida, Water Year 1978, v. 4, Northwest Florida: Water Data Report FL 78-4.

21

- U.S. Geological Survey, Water Resources Data for Florida, Water Year 1979, v. 4, Northwest Florida: Water Data Report FL 79-4.
- U.S. Geological Survey, Water Resources Data for Florida, Water Year 1980, v. 4, Northwest Florida: Water Data Report FL 80-4.
- U.S. Geological Survey, Water Resources Data for Florida, Water Year 1981, v. 4, Northwest Florida: Water Data Report Ft. 81-4.
- U.S. Geological Survey, Water Resources Data for Florida, Water Year 1982, v. 4, Northwest Florida: Water Data Report FL 82-4.
- U.S. Geological Survey, Water Resources Data for Florida, Water Year 1983, v. 4, Northwest Florida: Water Data Report Ft, 83-4.
- U.S. Geological Survey, Water Resources Data for Florida, Water Year 1984, v. 4, Northwest Florida: Water Data Report FL 84-4.
- U.S. Geological Survey, Water Resources Data for Florida, Water Year 1985, v. 4, Northwest Florida: Water Data Report FL 85-4.
- U.S. Geological Survey, Water Resources Data for Florida, Water Year 1986, v. 4, Northwest Florida: Water Data Report FL 86-4.
- U.S. Geological Survey, Water Resources Data for Florida, Water Year 1987, v. 4, Northwest Florida: Water Data Report FL 87-4.
- U.S. Geological Survey, Water Resources Data for Florida, Water Year 1988, v. 4, Northwest Florida: Water Data Report FL 88-4.
- U.S. Geological Survey, Water Resources Data for Florida, Water Year 1989, v. 4, Northwest Florida: Water Data Report FL 89-4.
- U.S. Geological Survey, Water Resources Data for Florida, Water Year 1990, v. 4, Northwest Florida: Water Data Report FL 90-4.
- U.S. Geological Survey, Water Resources Data for Florida, Water Year 1991, v. 4, Northwest Florida: Water Data Report FL 91-4.
- U.S. Geological Survey, Water Resources Data for Florida, Water Year 1992, v. 4, Northwest Florida: Water Data Report FL 92-4.
- U.S. Geological Survey, Water Resources Data for Florida, Water Year 1993, v. 4, Northwest Florida: Water Data Report FL 93-4.
- U.S. Geological Survey, Water Resources Data for Florida, Water Year 1994, v. 4, Northwest Florida: Water Data Report FL 94-4.
- U.S. Geological Survey, Water Resources Data for Florida, Water Year 1995, v. 4, Northwest Florida: Water Data Report FL 95-4.
- U.S. Geological Survey, Water Resources Data for Florida, Water Year 1996, v. 4, Northwest Florida: Water Data Report FL 96-4.

- Vecchioli, J., Tibbals, C.H., Duerr, A.D. and Hutchinson, C.B., 1990, Ground-water Recharge in Florida A Pilot Study in Okaloosa, Pasco, and Volusia Counties: U.S. Geological Survey, Water-Resources Investigations Report 90-4195, 16 p.
- Vernon, R.O., 1942, Geology of Holmes and Washington Counties, Florida: Florida Geological Survey, Bulletin 21, 161 p.
- Vernon, R.O. and Puri, H.S., 1964, Geologic Map of Florida: Florida Bureau of Geology, Map Series No. 18, 1 sheet.
- Vernon, R.O., 1973, Top of the Floridan Artesian Aquifer: Florida Bureau of Geology, Map Series No. 56, 1 sheet.
- Wagner, J.R., Lewls, C., Hayes, L.R. and Barr, D.E., 1980, Hydrologic Data for Okaloosa, Walton and Southeastern Santa Rosa Counties, Florida: U.S. Geological Survey, Open-File Report 80-741, 228 p.
- Wagner, J.R., Hodecker, E.A. and Murphy, R., 1980, Evaluation of Industrial Water Availability for Selected Areas of the Northwest Florida Water Management District, Water Resources Assessment 80-1, 391 p.
- Wagner, J.R., 1981, Groundwater Evaluation, City of Quincy and Vicinity, Northwest Florida: Northwest Florida Water Management District, Technical File Report 81-6, 5 p.
- Wagner, J.R., 1982a, Groundwater Resources of the Little River Basin and Vicinity, Northwest Florida: Northwest Florida Water Management District, Water Resources Special Report 82-2, 62 p.
- Wagner, J.R., 1982b, Hydrogeology of the Northwest Florida Water Management District: In Ground Water in Florida Proceedings of the First Annual Symposium on Florida Hydrogeology: Northwest Florida Water Management District, Public Information Bulletin 82-2, pp. 37-50.
- Wagner, J.R. and Musgrove, R.J., 1983, Hydrologic Assessment of Lake famonia and famonia Sink, Leon County, Florida: Northwest Florida Water Management District, Water Resources Special Report 83-1, 50 p.
- Wagner, J.R. and Allen, T.W., 1984, Groundwater Assessment for the Apalachicola-Chattahoochee-Flint River Basin – in 1984 Water Assessment for the ACF River Basins: U.S. Army Corps of Engineers, Volume 3, Appendix III, Water Resources, Section 3, Groundwater Section, 127 p.
- Wagner, J.R., 1984, Hydrogeologic Assessment of the October 1982 Draining of Lake Jackson, Leon County, Florida: Northwest Florida Water Management District, Water Resources Special Report 84-1, 37 p.
- Wagner, J.R., Allen, T.W., Clemens, L.A. and Dalton, J.B., 1984, Ambient Groundwater Monitoring Program – Phase I: Northwest Florida Water Management District, DER Contract Number WM65, 38 plates, 154 p.
- Wagner, J.R., 1984, The Groundwater Resources of Jackson County, Florida: Northwest Florida Water Management District, Public Information Bulletin 84-2, 7 p.
- Wagner, J.R., 1986, Groundwater Bibliography with Selected Geological References, Northwest Florida Water Management District, Technical File Report 86-1, 25 p.

- Wagner, J.R., 1987, Groundwater in Escambia County, Florida: Northwest Florida Water Management District, Public Information Bulletin 87-2, 8 p.
- Wagner, J.R., 1988. Fundamental Groundwater Conditions within the Northwest Florida Water Management District: Northwest Florida Water Management District, Public Information Bulletin 88-1, 24 p.
- Wagner, J.R., 1989. Potentiometric Surface of the Floridan Aquifer System in Northwest Florida, May 1986: Northwest Florida Water Management District, Water Resources Map Series 89-1, 1 sheet.
- Watts, G.B., 1983, The Sapp Battery Site, Jackson County, Florida Remedial Investigation Final Report: Florida Department of Environmental Regulation, Tallahassee, Florida, 188 p.
- Watts, G.B., Brown, N.A. and Martin, W.A., Jr., 1984. The Printer House/Visa Chrome, Inc., Leon County: Florida Department of Environmental Regulation, Groundwater Section, Groundwater Investigation Report No. 84-20, 80 p.
- Wilkins, K.T., Wagner, J.R. and Allen, T.W. 1985. Hydrogeologic Data for the Sand-and-Gravel Aquifer in Southern Escambia County, Florida: Northwest Florida Water Management District, Technical File Report 85-2, 153 p.
- Yurewicz, M.C., 1983, Hydrologic Data from an Area Southwest of Tallahassee, Florida, Where Municipal Wastewater Effluent is Applied by Spray Irrigation: U.S. Geological Survey, Open-File Report 83-769, 153 p.
- Yurewicz, M.C. and Rosenau, J.C., 1986. Effects on Ground Water of Spray Irrigation Using Treated Municipal Sewage Southwest of Tallahassee, Florida: U.S. Geological Survey, Water-Resources Investigations Report 86-4109, 52 p.

**CHAPTER IV: APPENDICES** 

# APPENDIX A DISTRICT-WIDE FEATURES

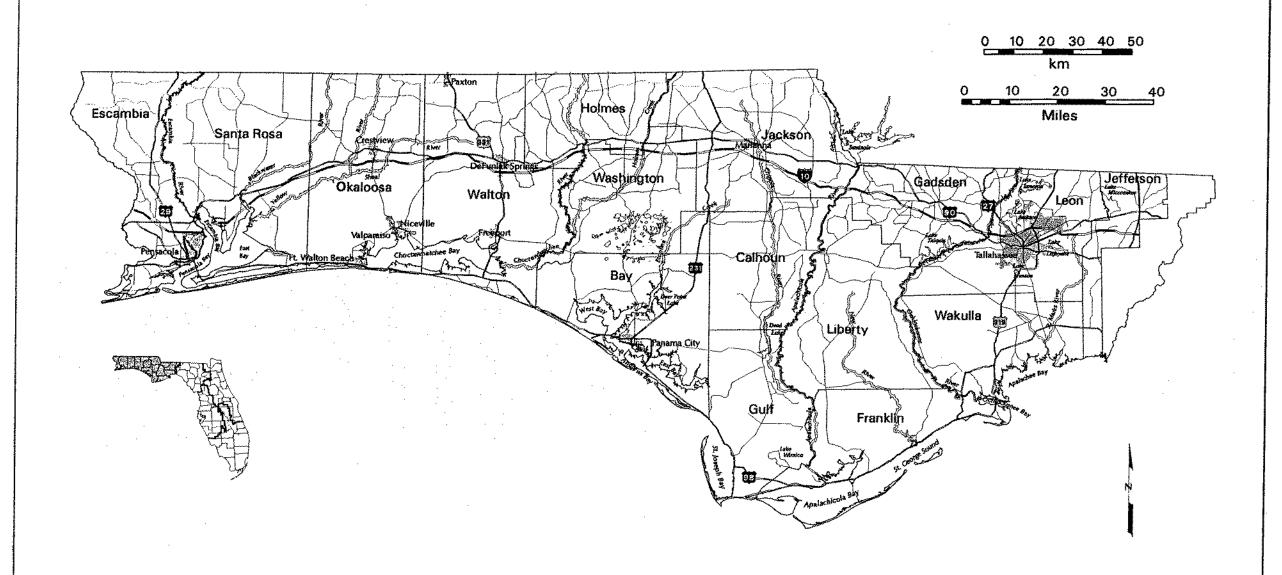
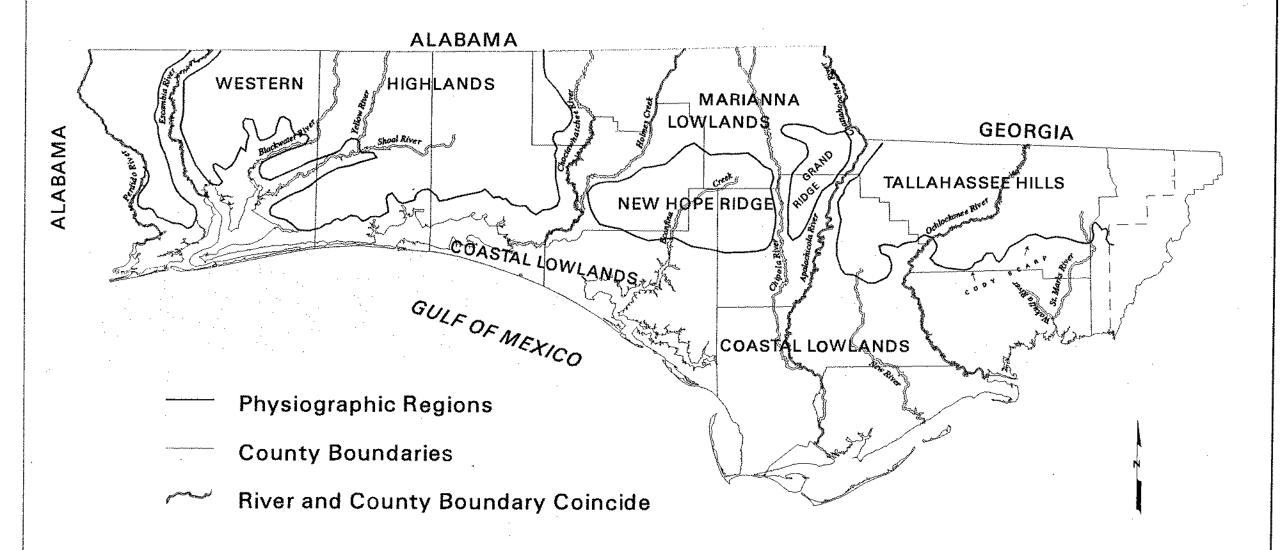


Figure A-1
Northwest Florida Water Management District




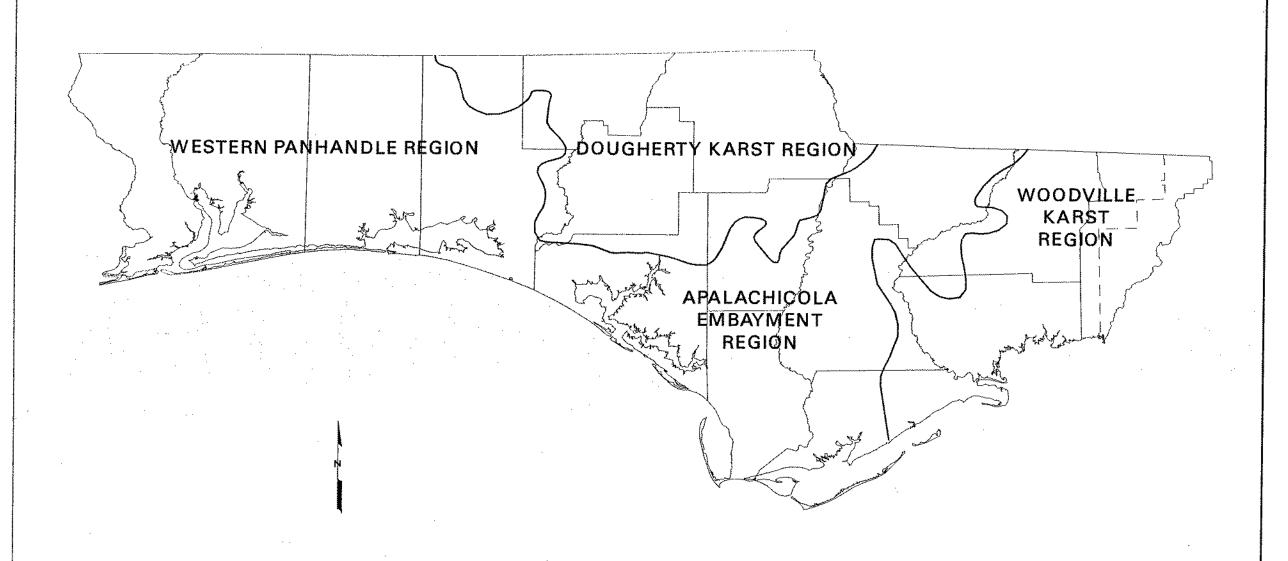


Figure A-2
Physiography and Rivers in
the Northwest Florida Water Management District



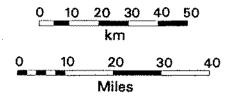
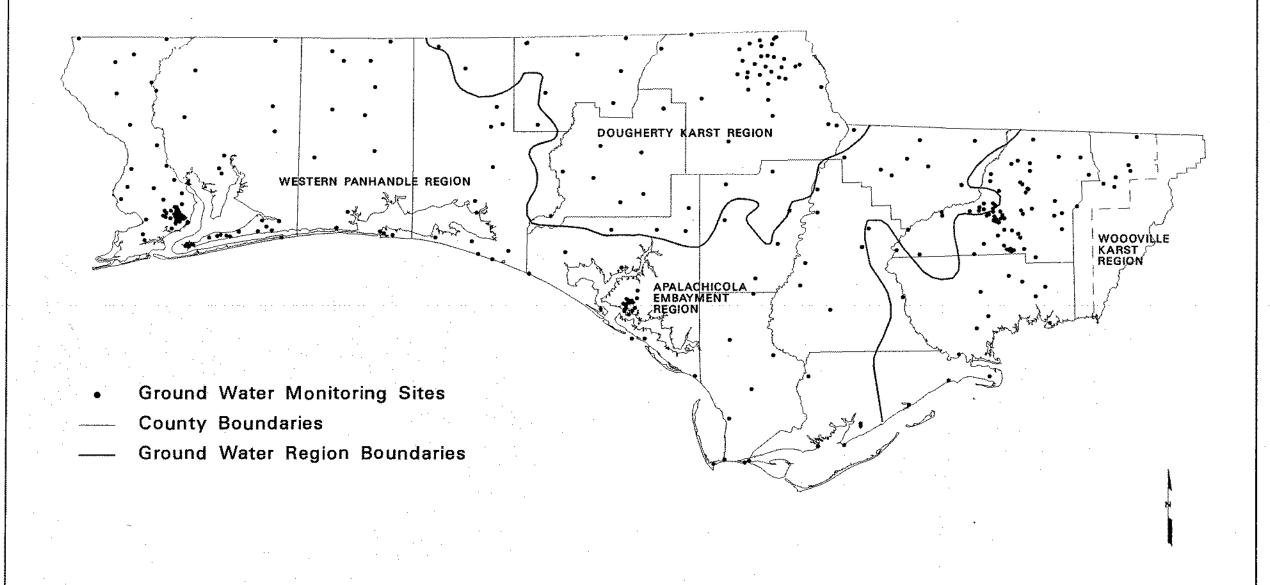
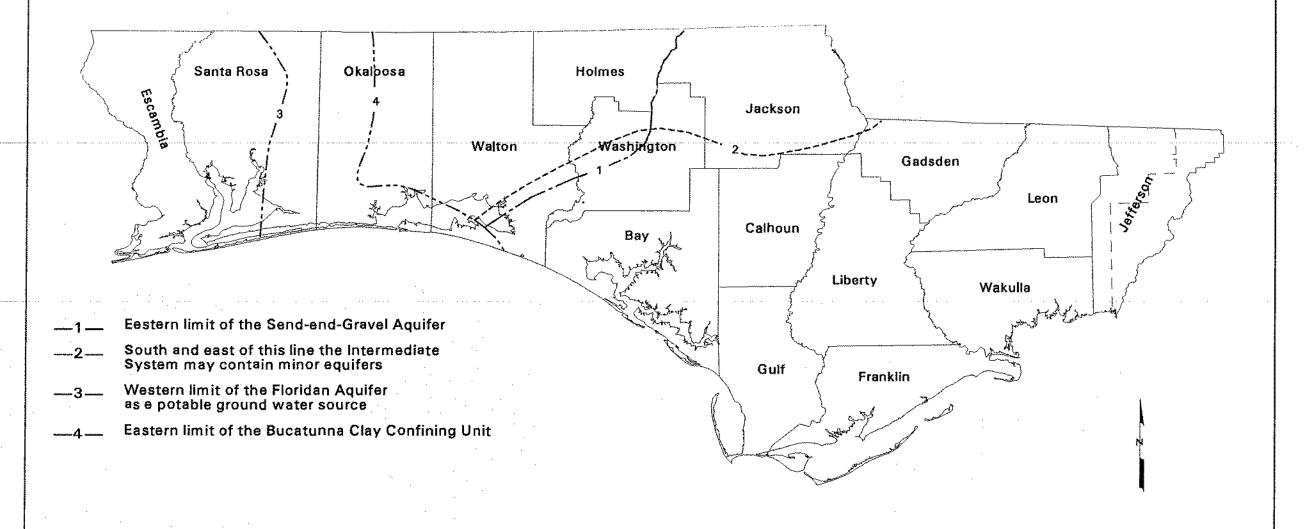


Figure A-3
Ground Water Regions in
the Northwest Florida Water Management District



0 10 20 30 40 50 km 0 10 20 30 40 Miles

Figure A-4
Ground Water Quality Monitoring Sites in
the Northwest Florida Water Management District






Figure A-5

Occurrence and Extent of Hydrogeologic Units in the Northwest Florida Water Management District

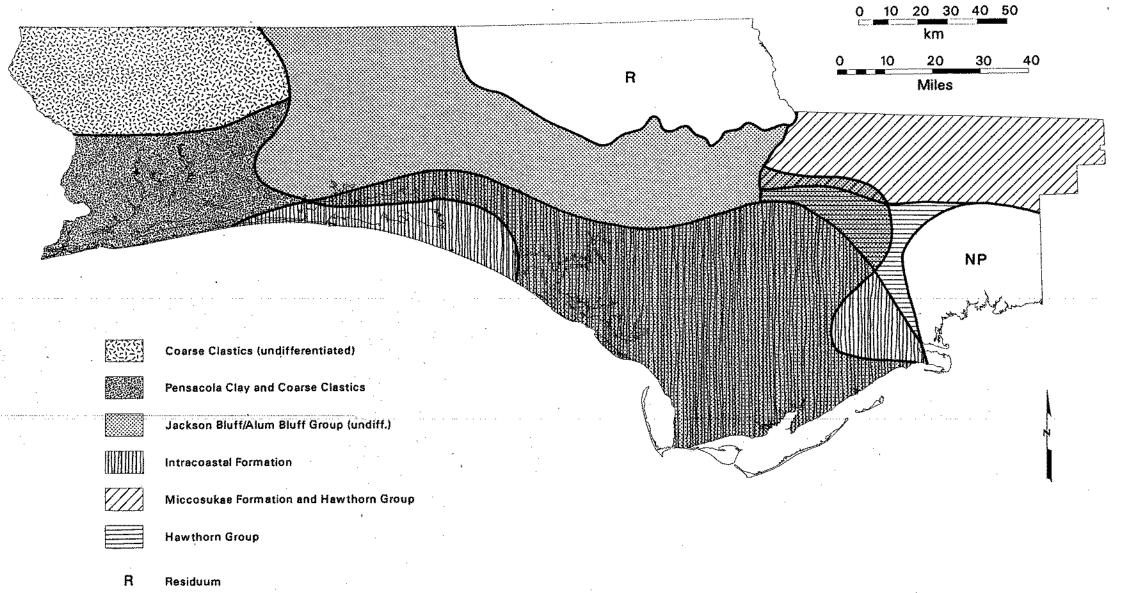


Figure A-6

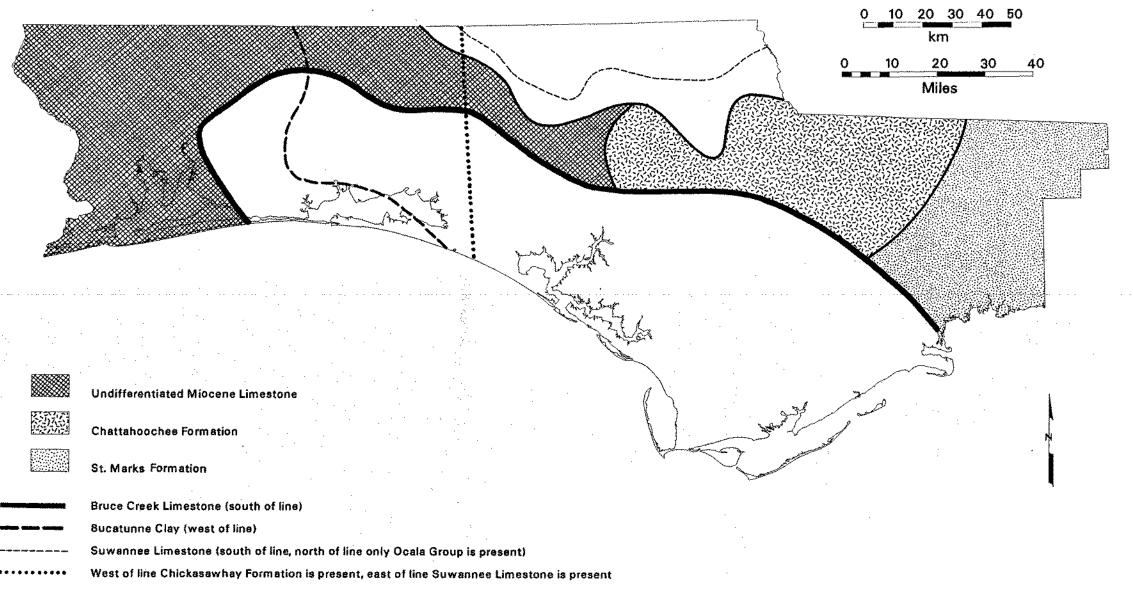
Areal Extent of Stratigraphic Units

Composing the Intermediate System

Each areal extent of a stratigraphic unit is represented by uniqua symbol.

Due to the occurrence of two or more units in an area the symbols may overlap.

Intermediate System not present

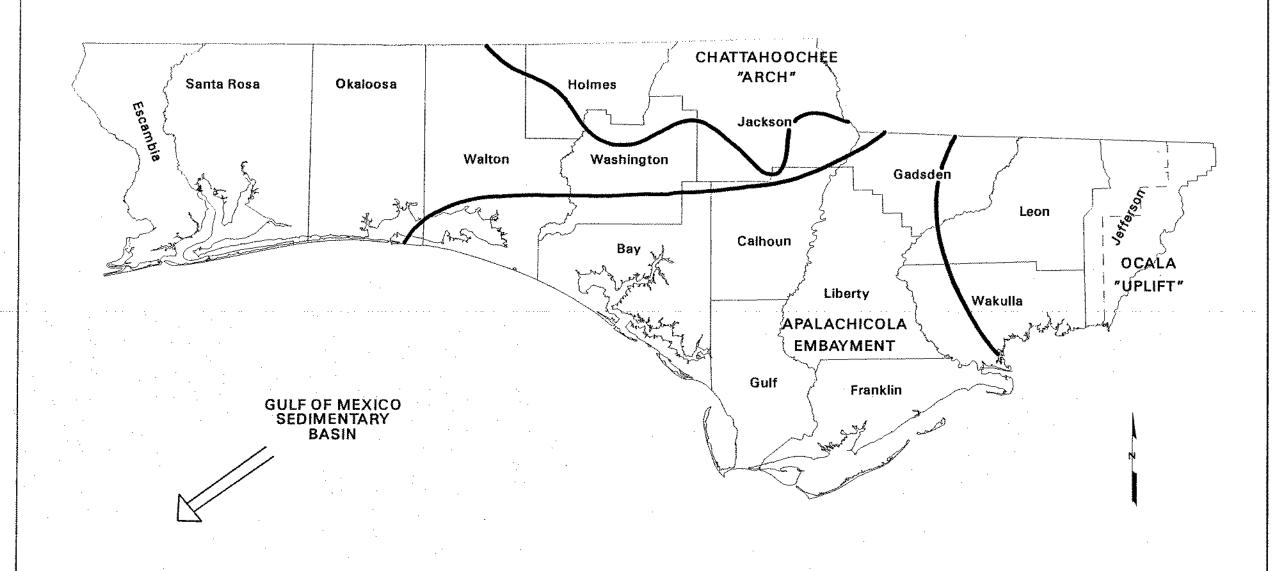


Ocala Group underlies entire District

Figure A-7

Areal Extent of Stratigraphic Units

Composing the Floridan Aquifer System



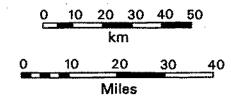
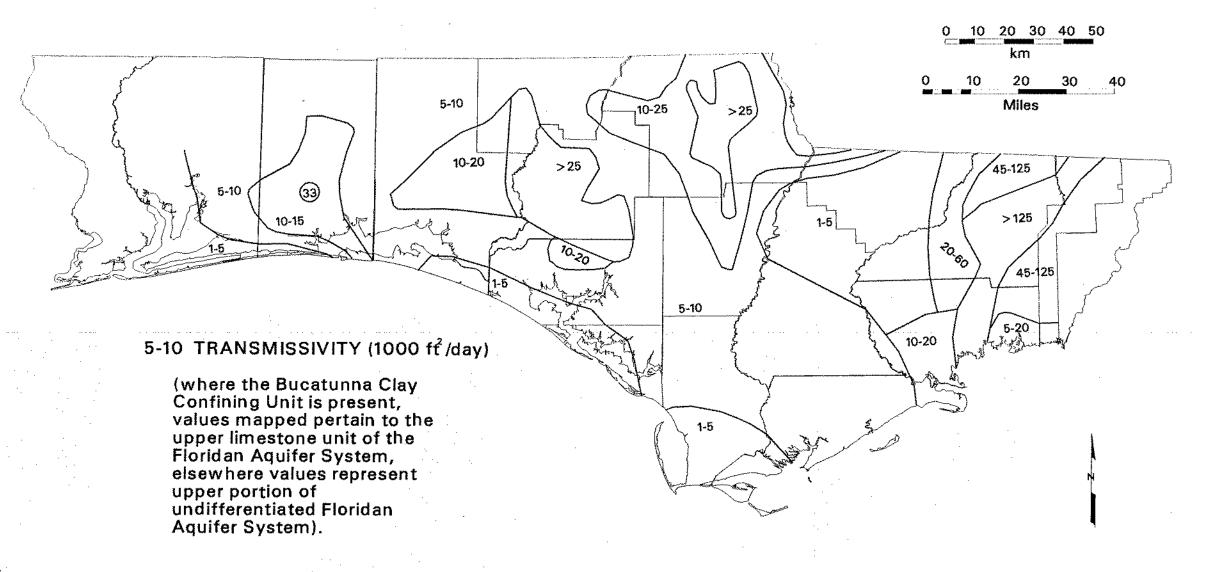
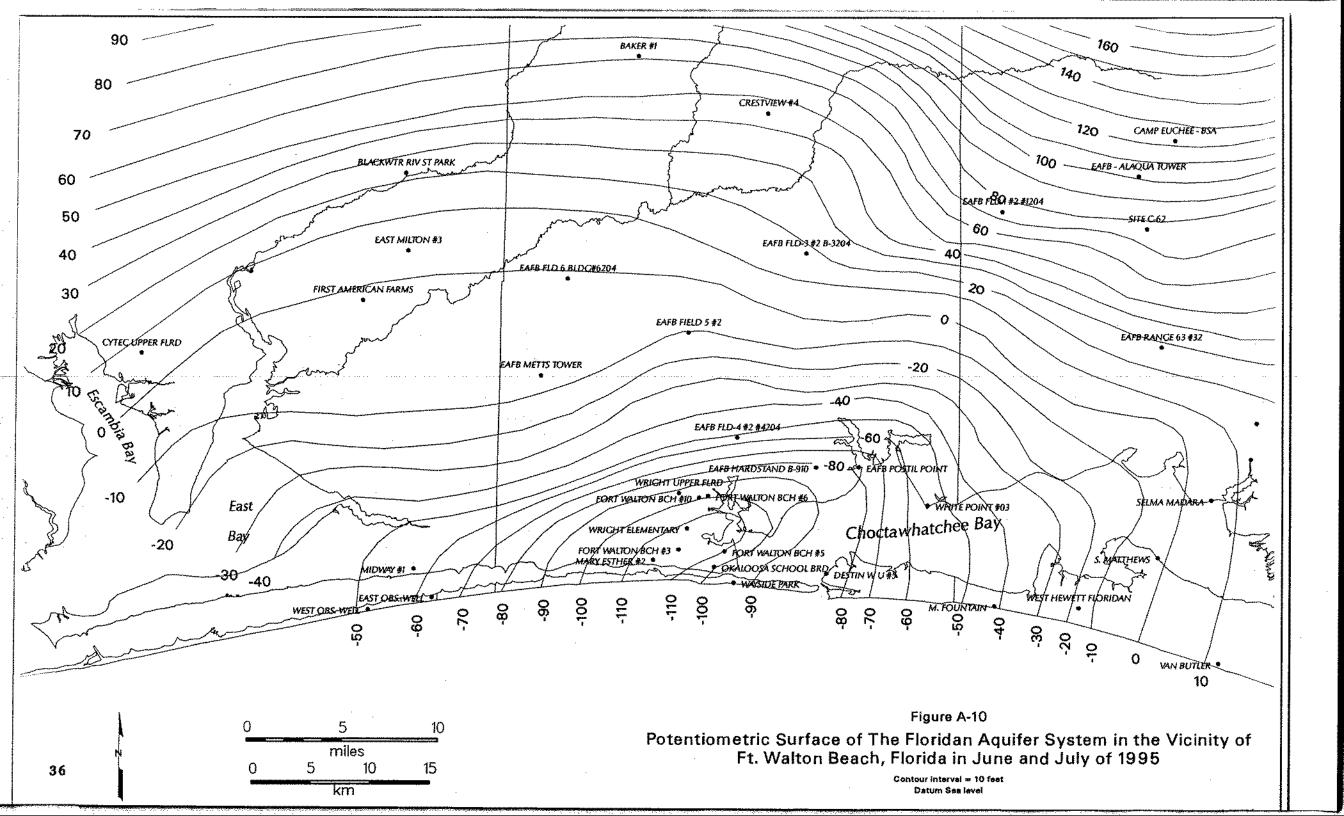


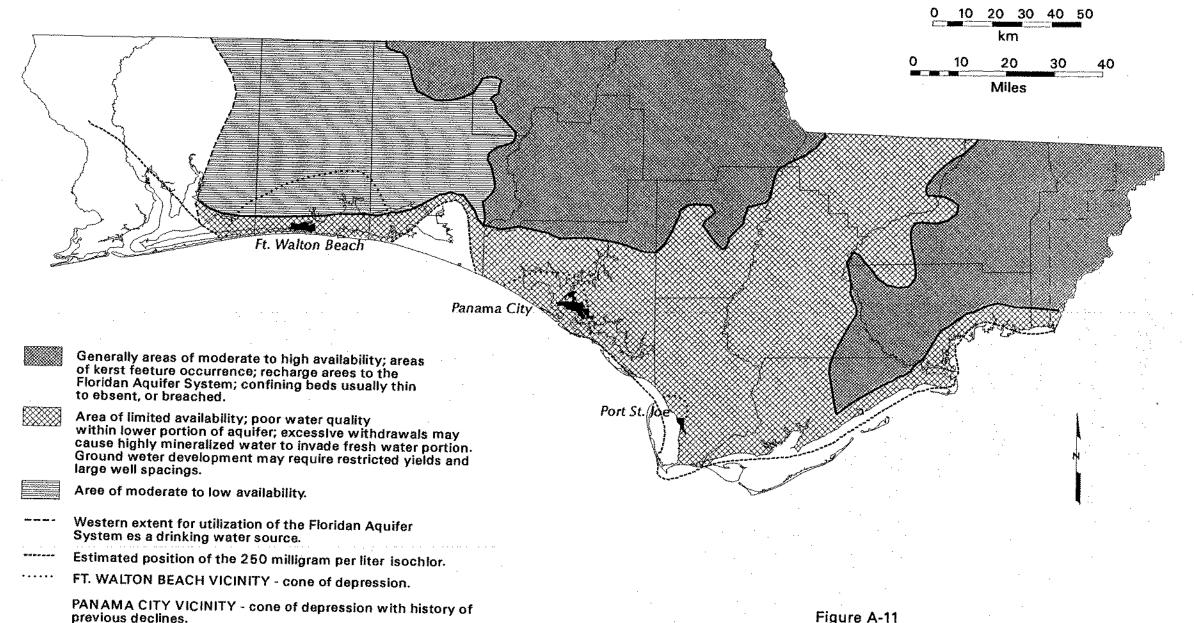
Figure A-8
Geologic Structures Influencing Subsurface
Within Northwest Florida



NOTE: Transmissivity is variable and dependent on aquifer interval tested.

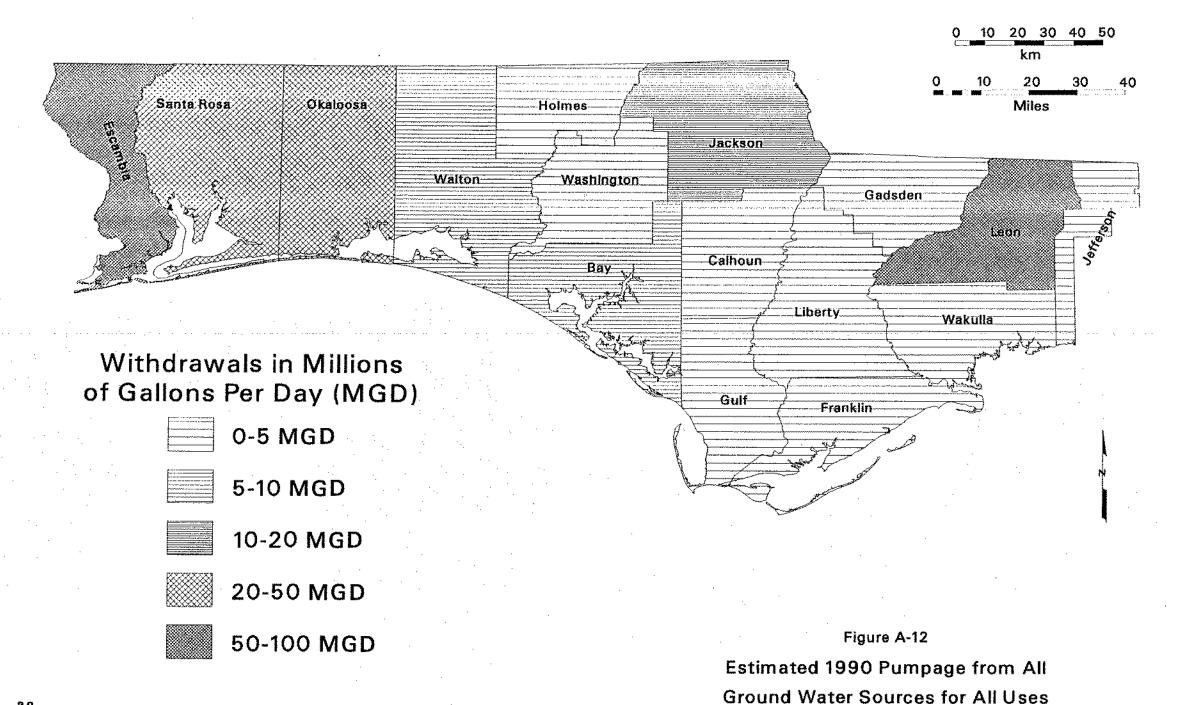
Figure A-9
Estimated Transmissivity Distribution for the Floridan Aquifer System





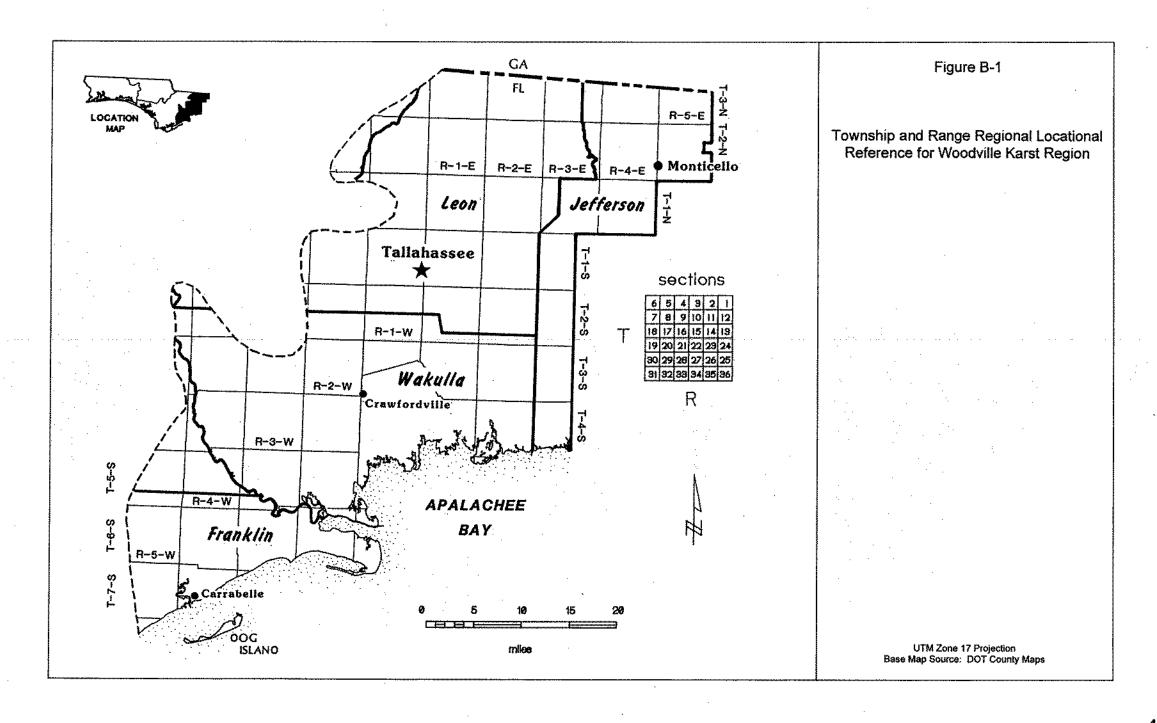
PORT ST. JOE VICINITY - history of previous water level declines.

Figure A-11
Generalized Ground Water Availability
from the Floridan Aquifer System



# APPENDIX B

# **WOODVILLE KARST REGION**



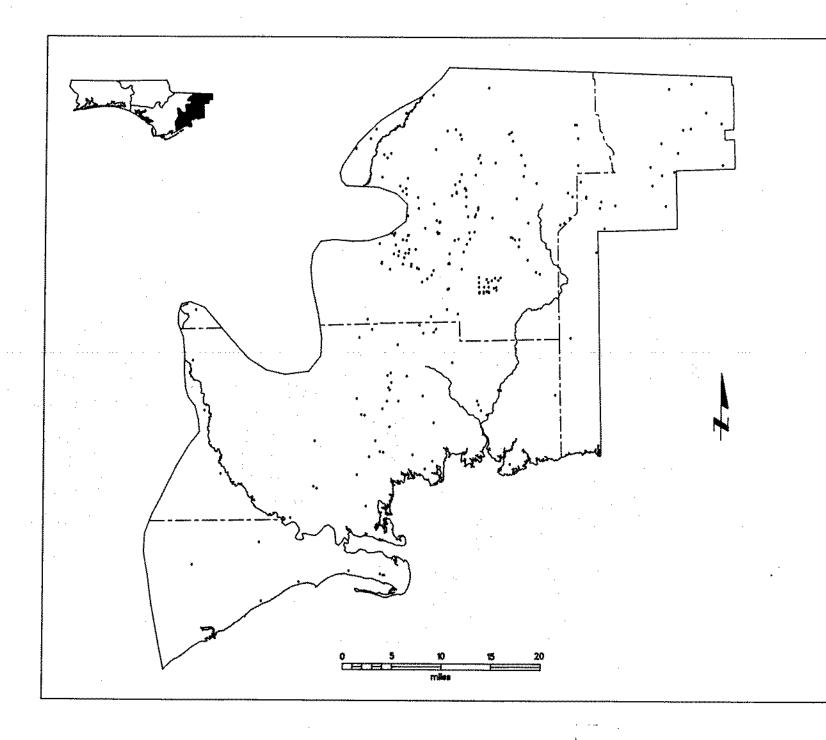
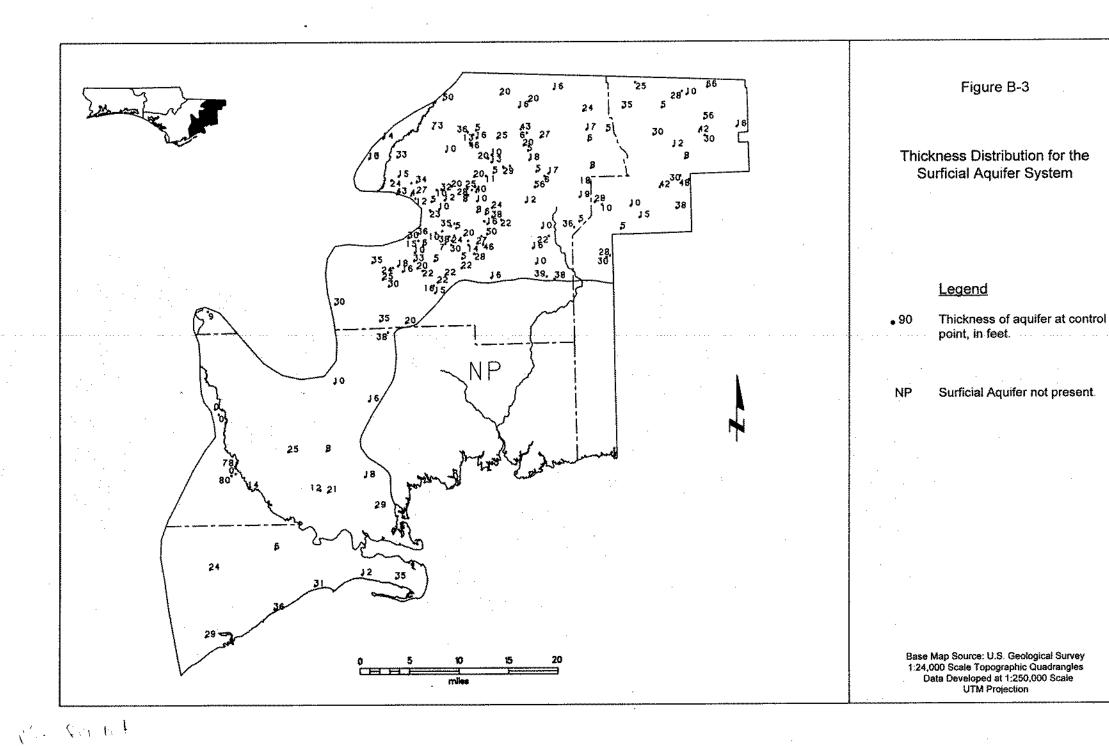


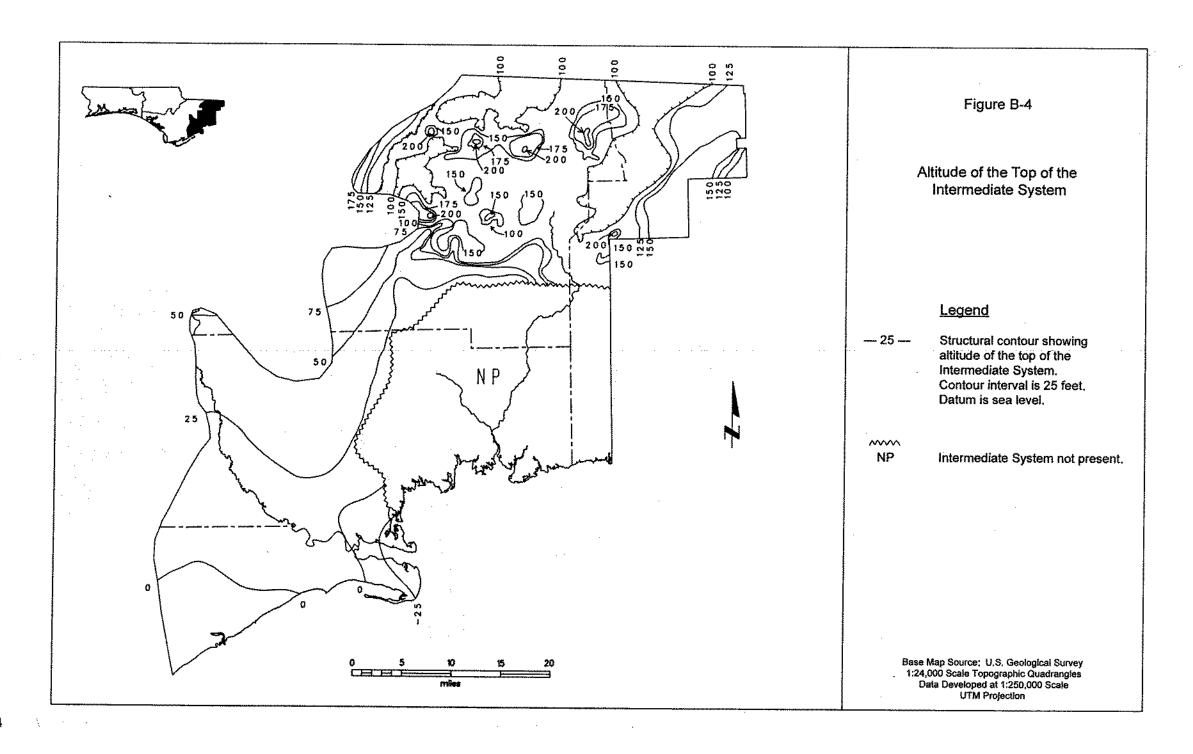
Figure B-2

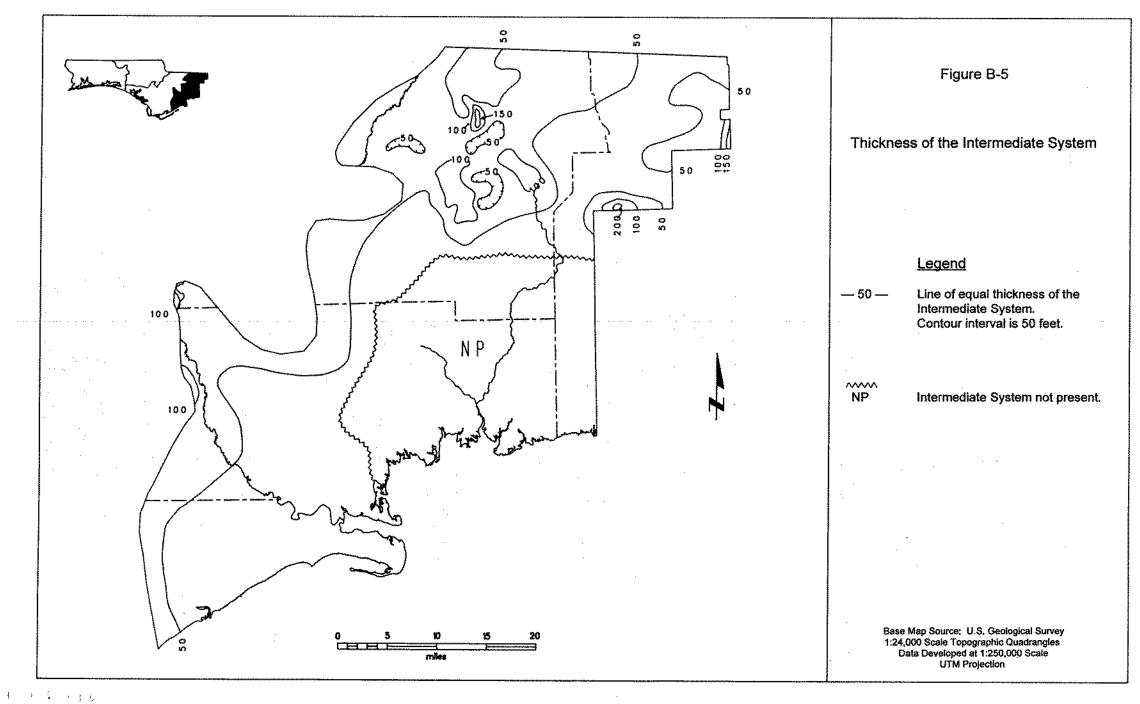
Distribution of Hydrogeologic Data Control

# Legend

 Control site with geophysical log data.







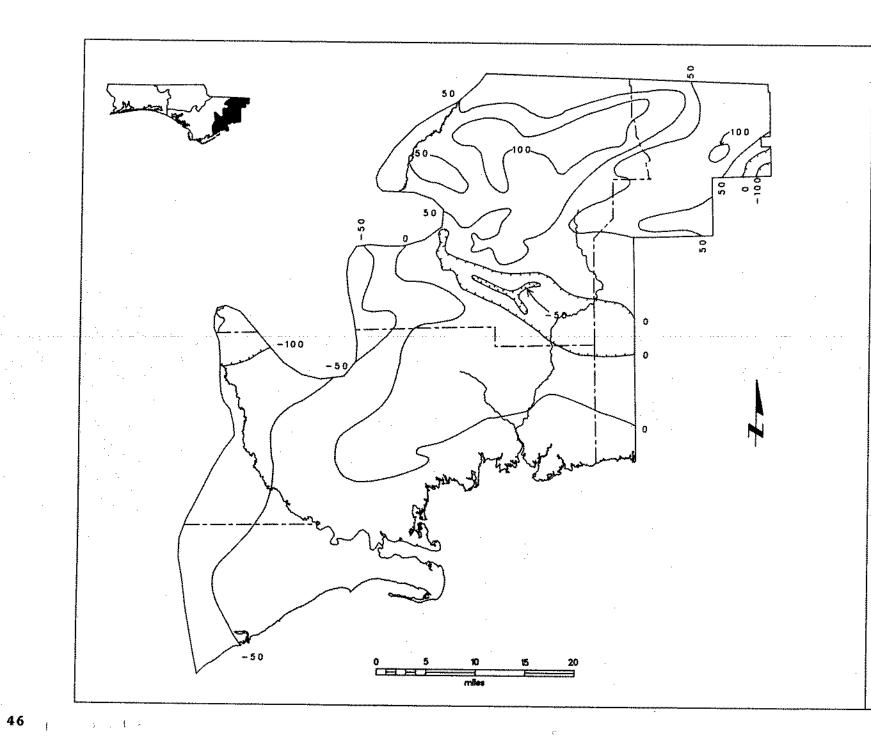
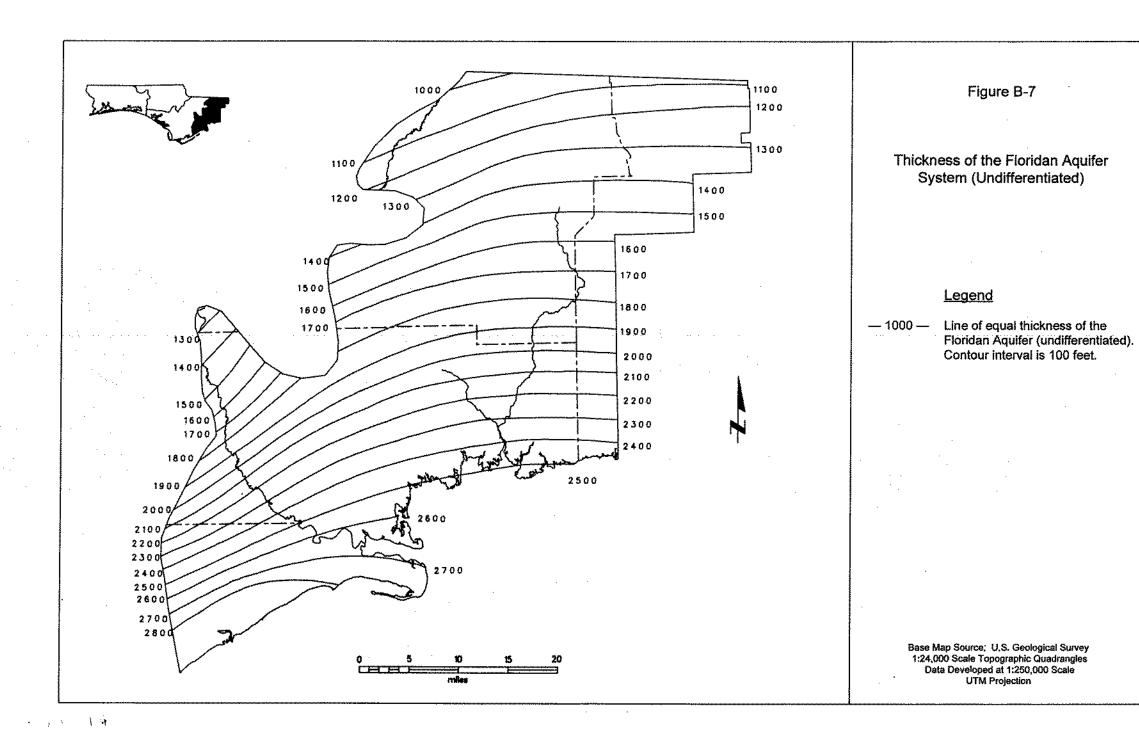


Figure B-6

Altitude of the Top of the Floridan Aquifer System

## Legend

Structural contour showing altitude of the top of the Floridan Aquifer System. Contour interval is 50 feet. Datum is sea level.



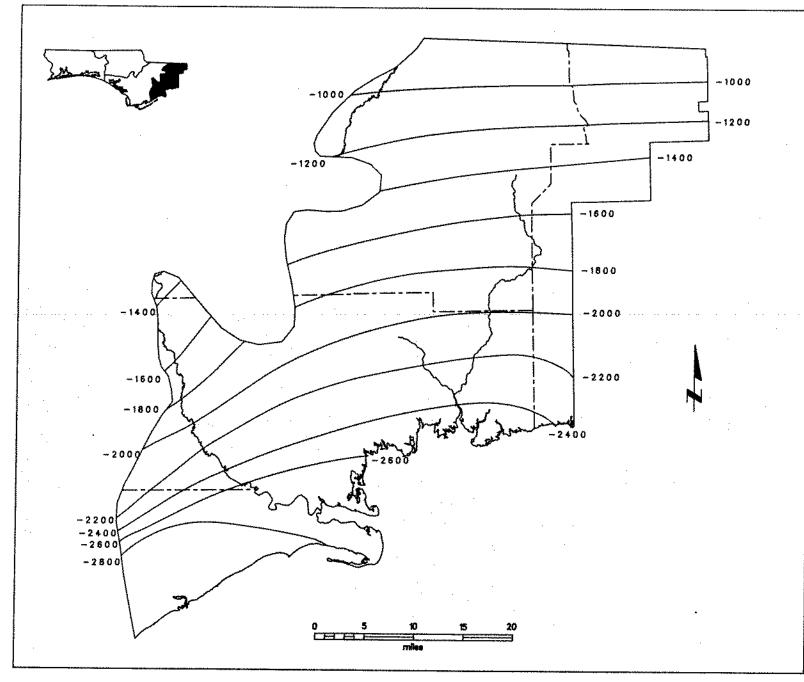
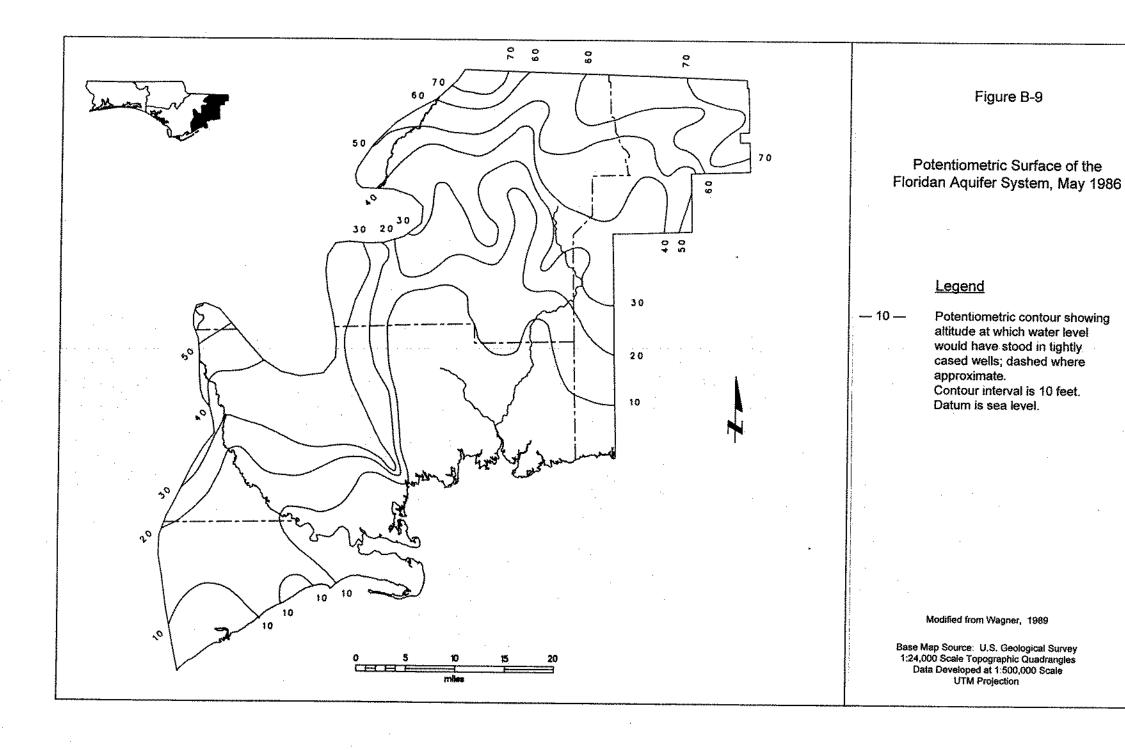


Figure B-8

Altitude of the Top of the Sub-Floridan System

## Legend

-- -1000 — Structural contour showing altitude of the top of the Sub-Floridan System.
 Contour interval is 200 feet.
 Datum is sea level.



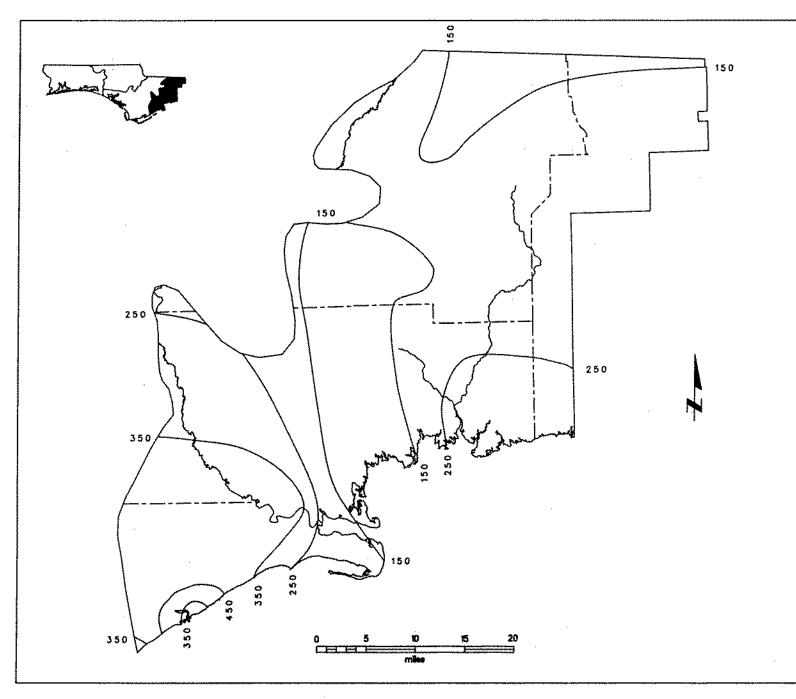


Figure B-10

**Total Dissolved Solids Concentrations** for Ground Water from the Floridan Aquifer System

## Legend

--- 150 ---Line of equal total dissolved solids concentration in milligrams per liter (mg/L). Contour interval is 100 mg/L.

> Concentrations greater than 500 mg/L exceed recommended limits for drinking water. Wells tapping deeper portions of aquifer may yield water with concentrations that exceed 500 mg/L.

# TABLE BI.- TYPICAL LITHOLOGY OF HYDROGEOLOGIC SYSTEMS WITHIN THE WOODVILLE KARST REGION

## SURFICIAL AQUIFER SYSTEM

- \* Unit is a very thin veneer to absent in south-southeastern portion of region.
- \* Very fine to very coarse loose sand, graded and bedded, light colored, some carbonaceous zones, clay lenses present.

## INTERMEDIATE SYSTEM

- \* Entire unit absent in south-southeastern portion of region; sporadically absent in northnortheast portion of region.
- \* Heterogeneous clastics, interbedded and cross-bedded clays, silts, sands and gravels of varying coarseness and admixtures, varicolored generally grayish-orange to grayish-red, mottled, sandstone lenses may be present; also ironstone pebbles; moderately to poorly sorted.
- Western Edge Only Typically greenish-gray to brown, very macrofossiliferous, clayey sand and sandy clay; mollusk shells abundant throughout; sandy, light orange to cream, very light gray or off white marl in southwest.
- \* Southwestern Edge Very sandy highly microfossilferous; poorly consolidated, olive gray limestone; generally argillaceous, micritic and phosphatic.
- \* Dominantly sandy clay to very sandy clayey sand; earbonate content increases to west; fine to medium grained sand; sand-sized phosphorite; silt, clay, and sandy phosphoritic limestone; limestone very pale orange, very finely erystalline, moderately sandy, slightly to moderately phosphoritic, dolomitized and partially recrystallized; to the east, pale olive, light greenish gray, yellowish gray, light gray to yellow; sandy, waxy clay; thin sandy limestone stringers; dolomite may be present.

## FLORIDAN AQUIFER SYSTEM

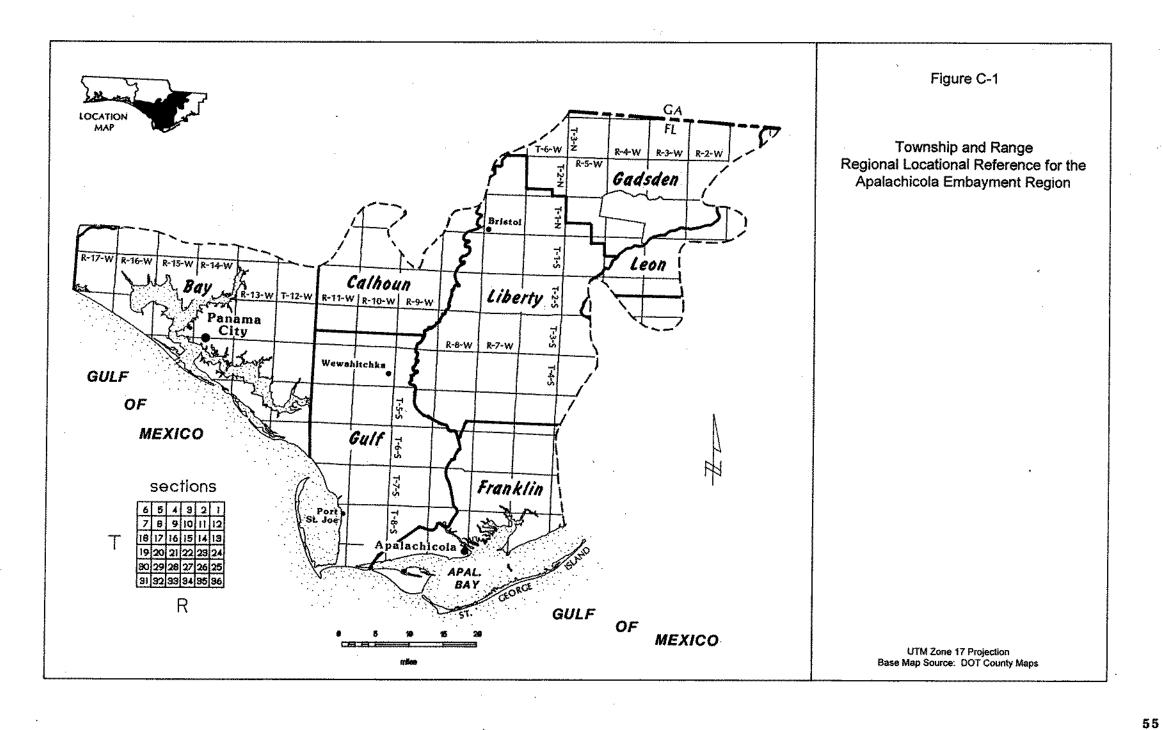
- \* Southwestern Edge White to light yellow gray, moderately indurated, cemented sandsize detrital calcite; sandy highly fossiliferous limestone.
- \* Elsewhere, predominantly fine to medium grained, partially recrystallized, silty to sandy limestone with secondary dolomitization; white to very pale orange to grayish orange, finely crystalline mass with overall slightly chalky to earthy appearance; microfossils present but not common; generally not phosphoritic; poor to moderate porosity; silicified to the east.
- \* Very pale orange, abundantly microfossiliferous, granular, partially recrystallized, cemented sand-sized detrital calcite with finely crystalline matrix; can be weakly cemented, moderate to good porosity, partially dolomitized throughout entire section; chert zones may be present.
- \* Very pale orange, microcoquinoid, moderate to very porous, soft to medium hard limestone conglomerate; sometimes partially recrystallized; grayish orange, recrystallized, very dense dolomite with molds and casts; dolomite is secondary and for the most part the dolomitization has destroyed the original lithology.
- \* Pale orange, moderately indurated, soft, granular, poorly porous, microfossiliferous, sand-sized detrital calcite in a silty to finely crystalline matrix; also some beds of chert.
- \* Cream and tan, crystalline limestone, somewhat argillaceous; chert and gypsum common.

\* Pale orange recrystallized, microfossiliferous, very glauconitie, cemented sand-sized detrital calcite with noticeable intergranular porosity; dark yellow sucrosic crystalline, glauconitic dolomite; minor occurrence chert and gypsum.

## SUB-FLORIDAN SYSTEM

\* Pale orange, soft, argillaceous, slightly dolomitic, glauconitic, cemented silt to claysized detrital calcite; grayish green, calareous clay.

# APPENDIX C APALACHICOLA EMBAYMENT REGION



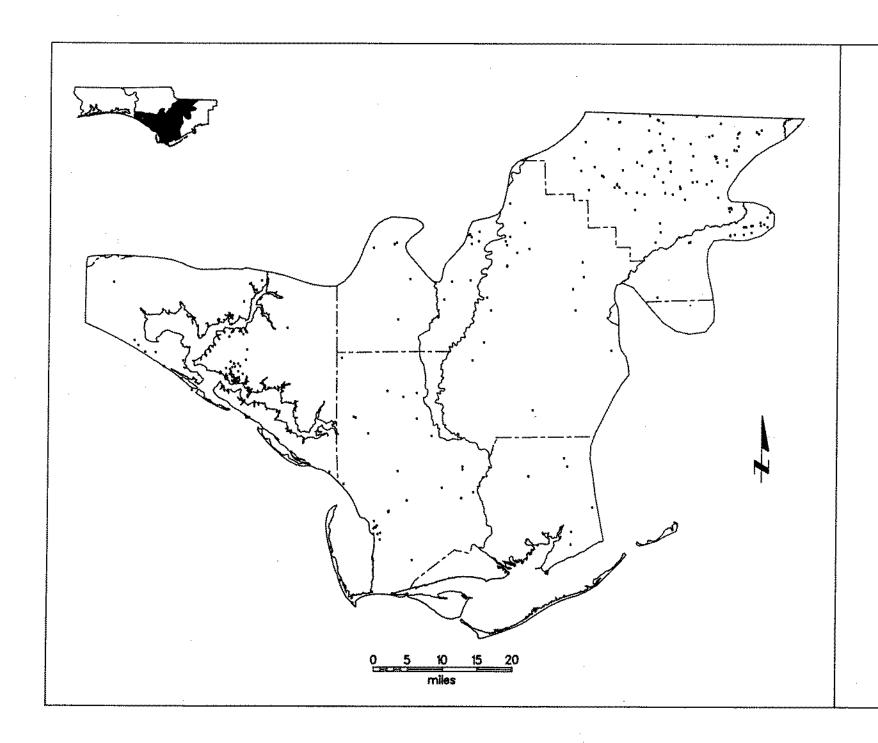


Figure C-2

# Distribution of Hydrogeologic Data Control

## <u>Legend</u>

Control site with geophysical log data.

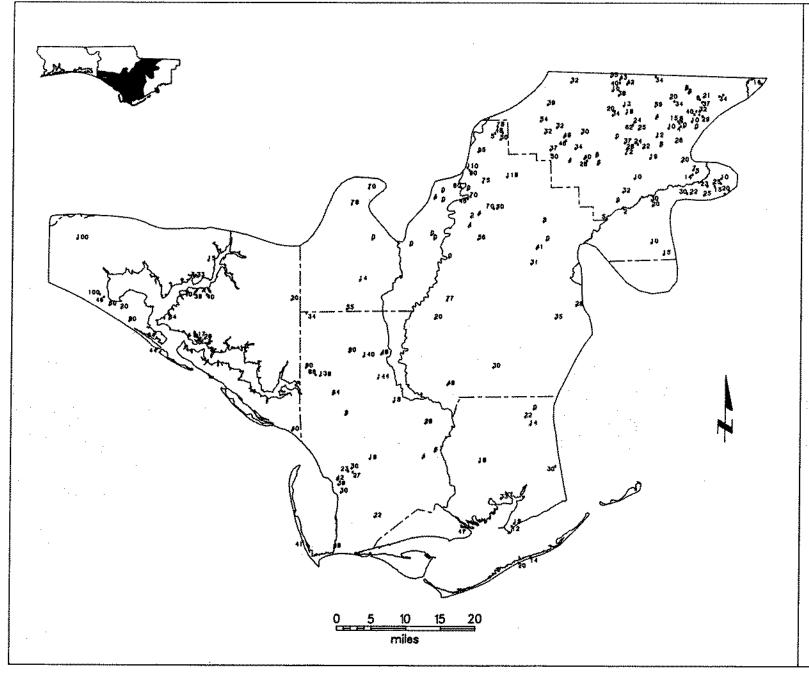


Figure C-3

Thickness Distribution for the Surficial Aquifer System

## Legend

• 90 Thickness of aquifer at control point, in feet.

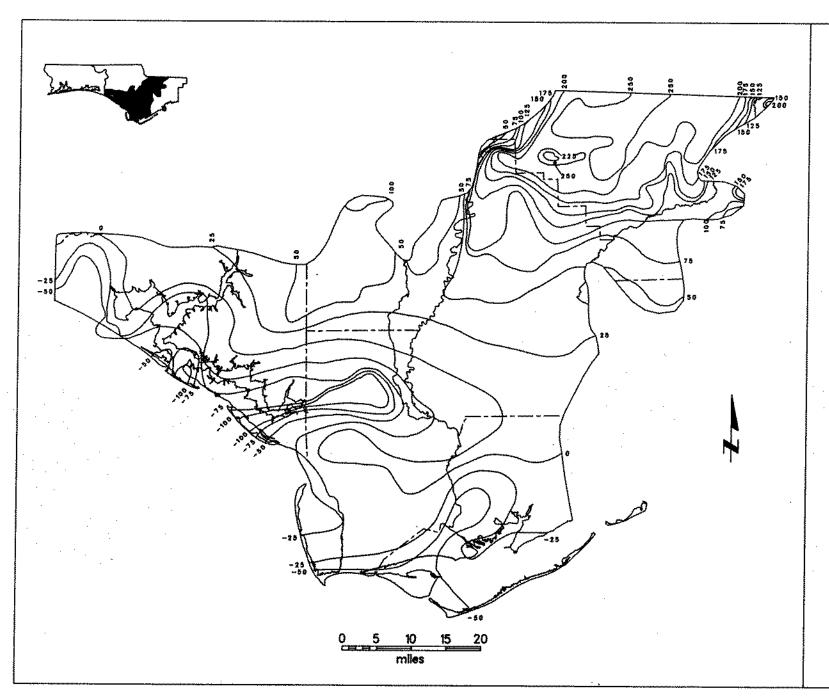
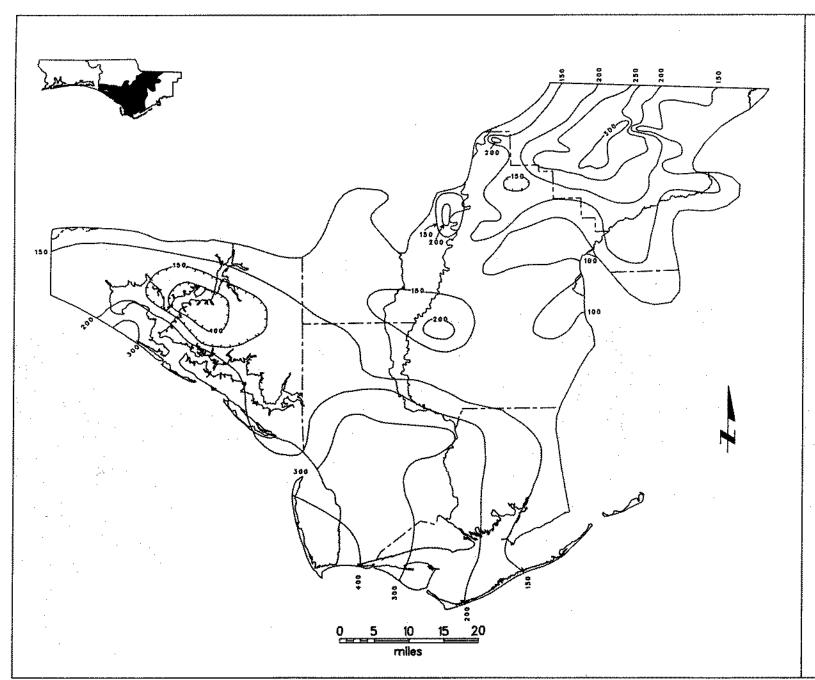


Figure C-4

Altitude of the Top of the Intermediate System

## Legend

Structural contour showing altitude of the top of the Intermediate System.
 Contour interval is 25 feet.
 Datum is sea level.



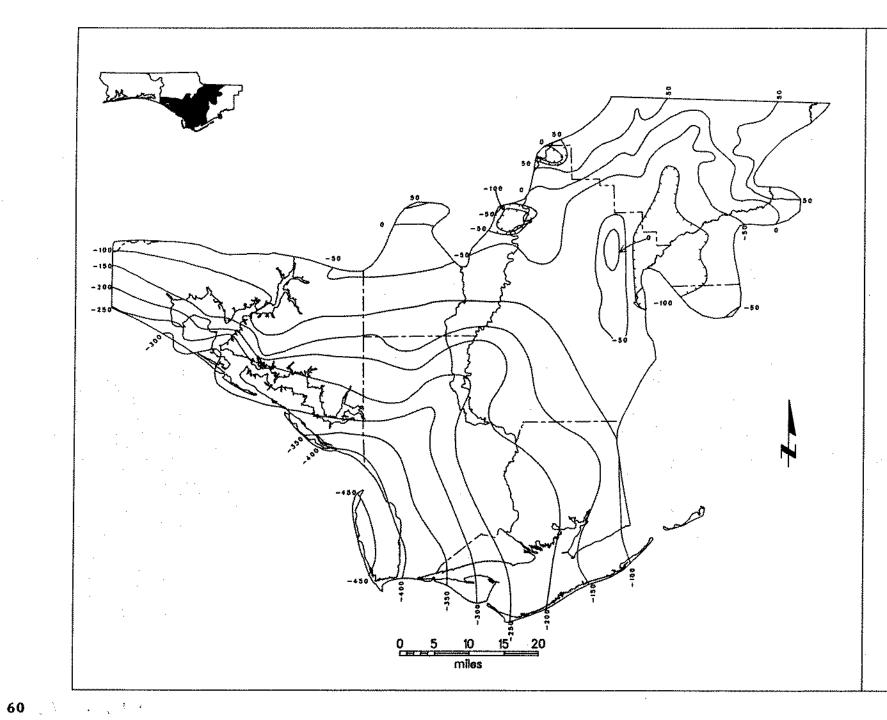
# Figure C-5

Thickness of the Intermediate System

## Legend

— 100 — Line of equal thickness of the Intermediate System.

Contour interval is 50 feet.

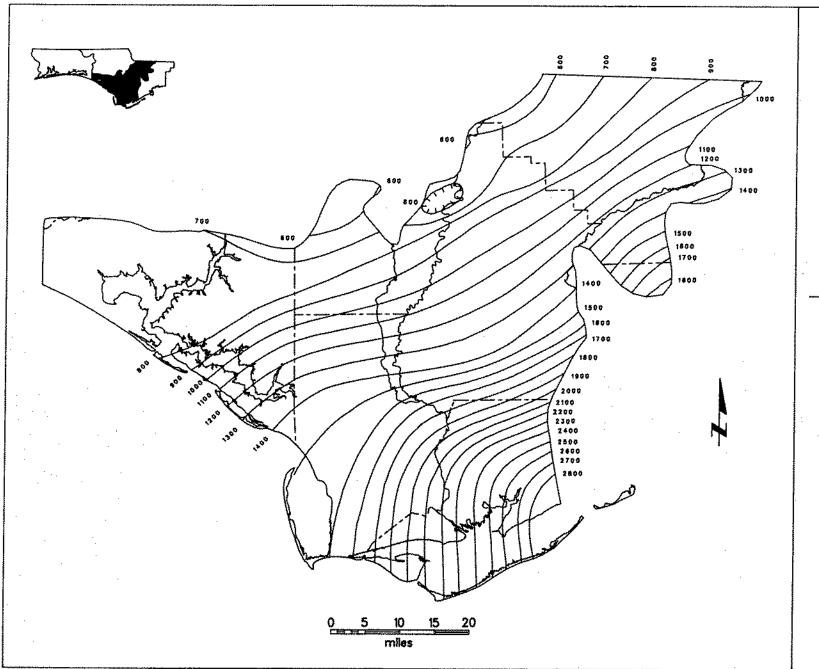


# Figure C-6

# Altitude of the Top of the Floridan Aquifer System

## Legend

<del>--- 50 ---</del> Structural contour showing altitude of the top of the Floridan Aquifer System. Contour interval is 50 feet. Datum is sea level.



A 7 1 - 1 - 1 - 1

Figure C-7

Thickness of the Floridan Aquifer System (Undifferentiated)

## <u>Legend</u>

— 600 — Line of equal thickness of the Floridan Aquifer (undifferentiated).
 Contour interval is 100 feet.

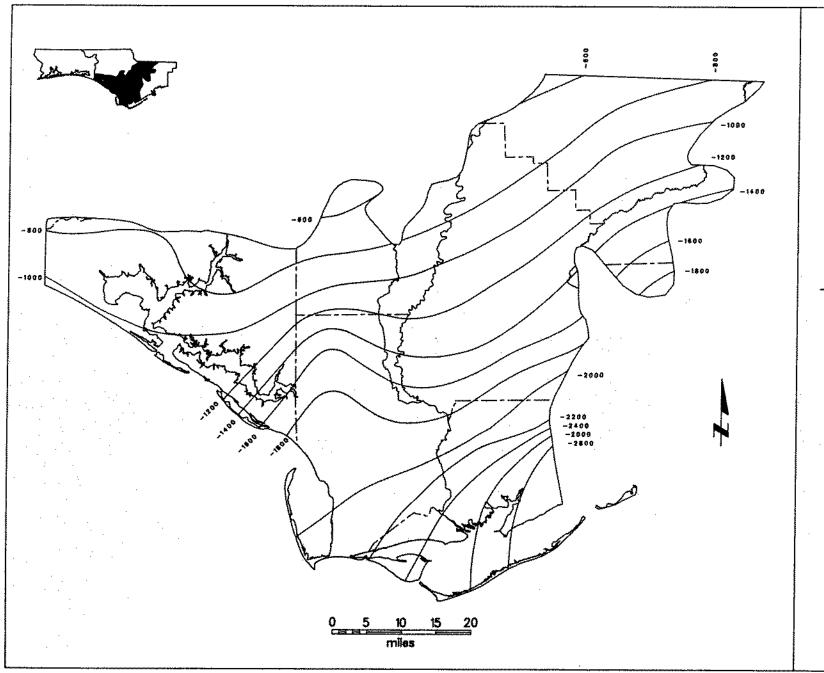


Figure C-8

Altitude of the Top of the Sub-Floridan System

## **Legend**

-- 600 -- Structural contour showing altitude of the top of the Sub-Floridan System.
 Contour interval is 200 feet.
 Datum is sea level.

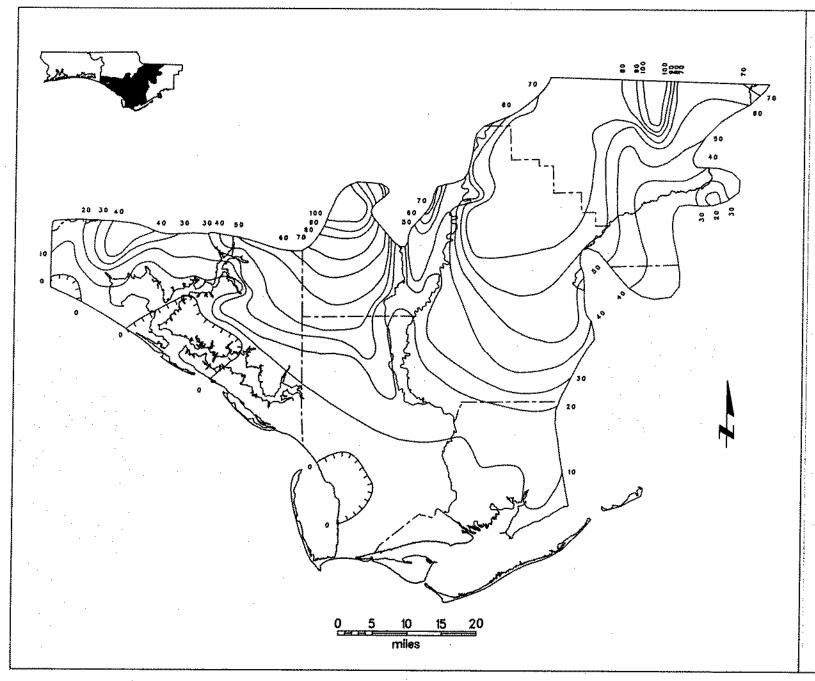


Figure C-9

Potentiometric Surface of the Floridan Aquifer System, May 1986

## Legend

— 10 — Potentiometric contour showing altitude at which water level would have stood in tightly cased wells; dashed where approximate.
 Contour interval is 10 feet.
 Datum is sea level.

Modified from Wagner, 1989

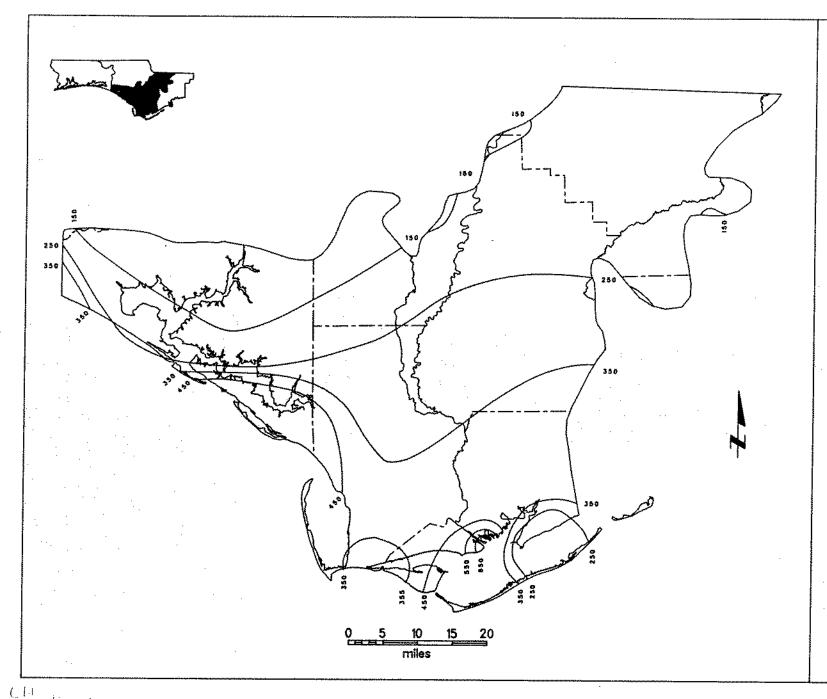


Figure C-10

Total Dissolved Solids Concentrations for Ground Water from the Floridan Aquifer System

## Legend

— 150 — Line of equal total dissolved solids concentration in milligrams per liter (mg/L).
 Contour interval is 100 mg/L.

Concentrations greater than 500 mg/L exceed recommended limits for drinking water. Wells tapping deeper portions of aquifer may yield water with concentrations that exceed 500 mg/L.

# TABLE CI.- TYPICAL LITHOLOGY OF HYDROGEOLOGIC SYSTEMS WITHIN APALACHICOLA EMBAYMENT REGION

## SURFICIAL AQUIFER SYSTEM

- \* Sands and clays of various admixtures.
- \* White to light gray sand, also orange clayey sands; gravels toward north; very fine to gravel; eastern edge: reddish siliciclastics; orange to red clayey, medium to coarse sands; clay lenses; quartz pebbles; cross bedding.

#### INTERMEDIATE SYSTEM

- \* Fine to medium clayey sands; gravels present; poorly indurated; mottled clays, sandy clays, ironstone pebbles.
- \* In Central and Southern Portions: Tan to orange brown to gray green, shell beds, interbedded with sandy clays and clayey sands; calcareous; macrofossiliferous; mollusk shells abundant; argillaceous; occasional sandy limestone; also described as poorly consolidated marl.
- \* In Northern Portion: Siliciclastic, white to light olive gray, very fine to medium grained clayed sand to sandy, silty clay; variable amounts of sand, limestone, dolomite, phosphorite; carbonate content increases downward; also sandy, clayey limestone or dolomitic limestone; often fossiliferous, molds and casts of mollusks; induration varies from poor to moderate; clay rich facies contain fullers earth beds.
- \* In Southern Portion: Olive gray green, microfossils abundant, very sandy, poorly consolidated, argillaceous, cemented sand-sized detrital calcite limestone; more sand upward and to west; calcium carbonate increases downward, phosphoritic.
- \* West of Apalachicola River: Very light orange, sandy limestone with crystal, micrite and pellet grain types, fine to coarse grained, sparry and micritic cement; foraminifera, mollusks, coral, bryozoans; variable induration, porosity, sand content, and presence of argillaceous material; updip poorly to moderately indurated, sandy; downdip better induration and lesser sand content.

#### FLORIDAN AOUIFER SYSTEM

- \* Southern Half of Region Only: White to light yellow gray, moderately indurated, cemented granular to sand-sized detrital calcite limestone, micritic, sandy; minor amounts phosphorite, glauconite and pyrite; dolomite and sparry calcite may be present; less indurated to east.
- \* Eastern Fringe Only: Very light gray to pale to yellowish gray to white, argillaceous, moderately indurated, massive limestone with casts and molds of mollusks; micritic limestone; minor beds of interbedded clay and sand; more calcareons to east; also greenish clay blebs.
- \* More silty, clayey or dolomitic than above; siliciclastic and more dolomitic to west; sandy dolomite with occasional occurrences of limestone, generally unfossiliferous; also white, hard to chalky limestone interspersed and alternating with sandy limestone and lenses of sandy clay; minor amounts of phosphorite.
- \* Updip: White to cream to light olive gray, fossiliferous, micritic to crystalline limestone; frequently containing brown dolomite and minor sand.
- Downdip: Light gray to yellow gray limestone with micrite and biogenic grain types, moderately indurated and contains fossils (mollusks, foraminifera), may be dolomitized and sucrosic dolomitic lithology, highly altered and recrystallized; minor amounts of clay; occasionally chalky.

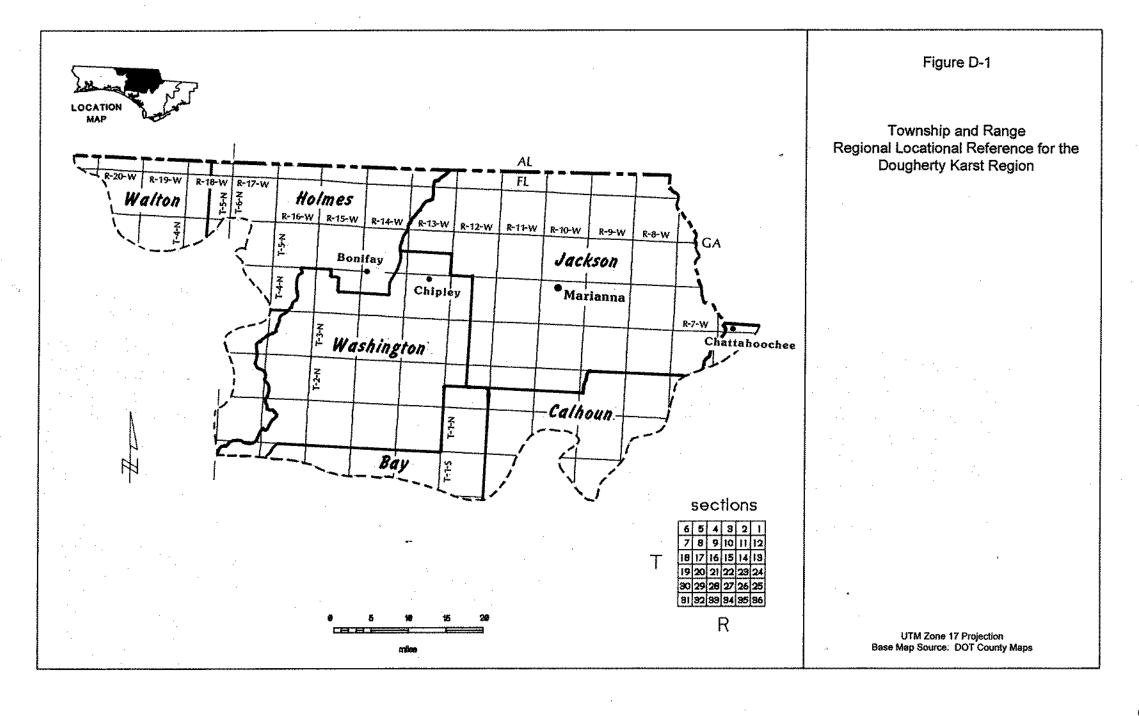
- West-Southwest: Primarily tan sucrosic dolomite, also dolomitic, fossiliferous limestone; sand interbedded.
- \* West-Southwest: Light gray, massive, chalky limestone; large foraminifera common; little glauconite; sand common; moderately to well indurated; biomicrite or wackestone.
- \* Updip: Cream colored, highly fossiliferous, crystalline, abundant foraminifera, varying amounts of sand, dolomite and clay.
- \* Downdip: Light orange to white limestone with high porosity, both micrite and sparry calcite cement, crystal and skeletal grain types, some glauconite and sand; abundant fossils; glauconite and chert occurrence increase with depth.
- Lower portion of nnit becomes more clastic to the west and more calcareous to the east;
- \* This part of unit is more clayey to the west and is part of the Sub-Floridan Confining Unit; to the east is more calacareons, and is part of the Floridan Aquifer System.
- \* Argillaceous, glauconitic, arenaceous, fossiliferous limestone, some beds of calcareous shale; also glauconitic and calcareous sandstone.

## SUB-FLORIDAN SYSTEM

 Argillaceous, dolomitic, glauconitic, cemented silt to clay-sized detrital calcite, interbedded calcareous clays and sandstones; calcareous shale sometimes laminated; minor beds of argillaceous, fossiliferous limestone.

# APPENDIX D

DOUGHERTY KARST REGION



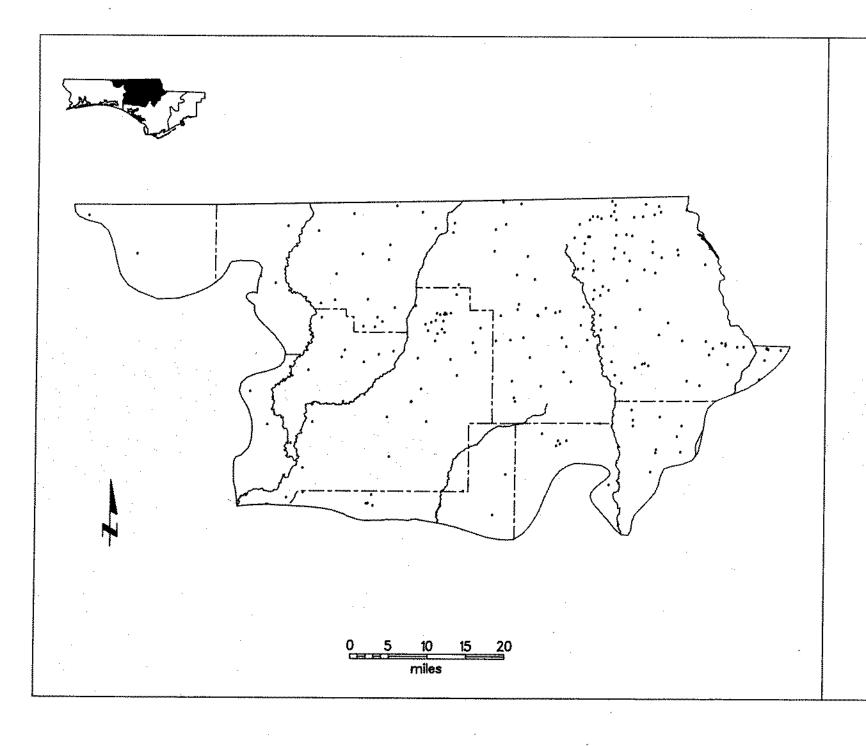


Figure D-2

### Distribution of Hydrogeologic Data Control

### Legend

Control site with geophysical log data.

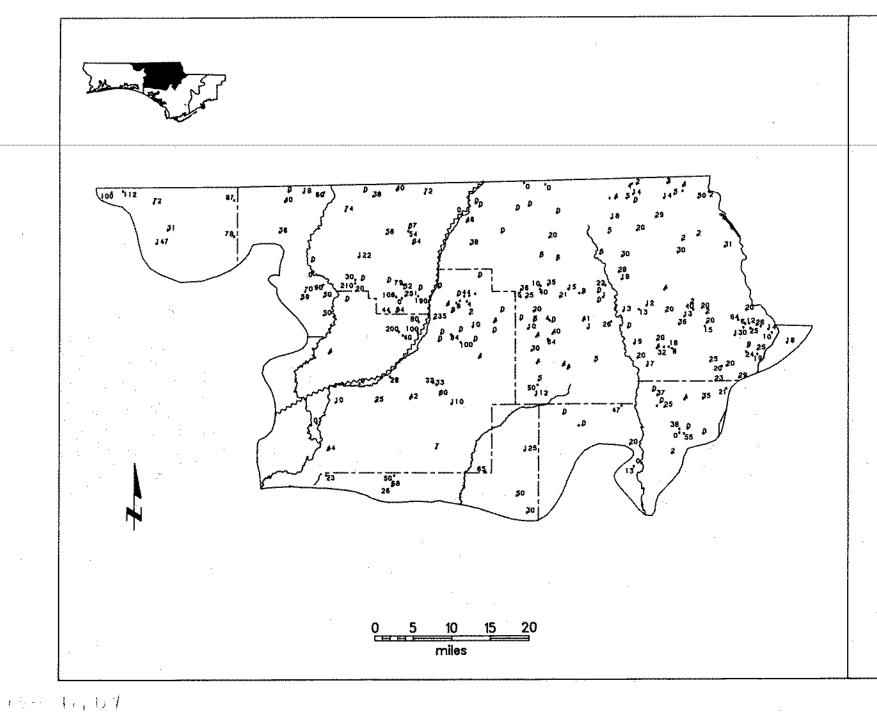


Figure D-3

Thickness Distribution for the Surficial Aquifer System

### Legend

• 90 Thickness of aquifer at control point, in feet.

West of line Surficial Aquifer
System is referred to as the
Sand-And-Gravel Aquifer. East
of line Surficial Aquifer System
is undifferentiated.

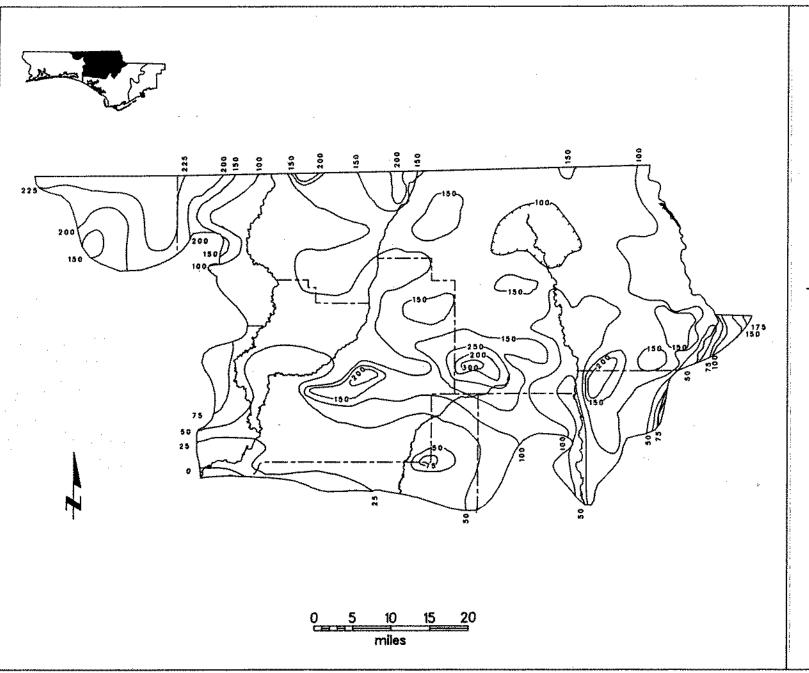


Figure D-4

Altitude of the Top of the Intermediate System

### **Legend**

— 50 — Structural contour showing altitude of the top of the Intermediate System.
Contour interval is 50 feet with supplementary contours at 25 foot intervals.
Datum is sea level.

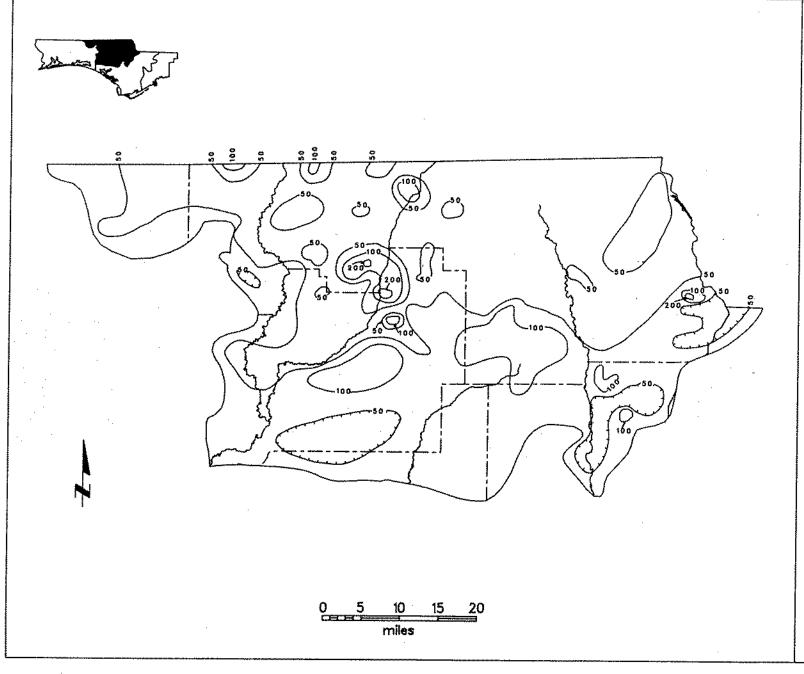


Figure D-5

Thickness of the Intermediate System

### Legend

-- 50 -- Line of equal thickness of the Intermediate System.
Contour interval is 50 feet.

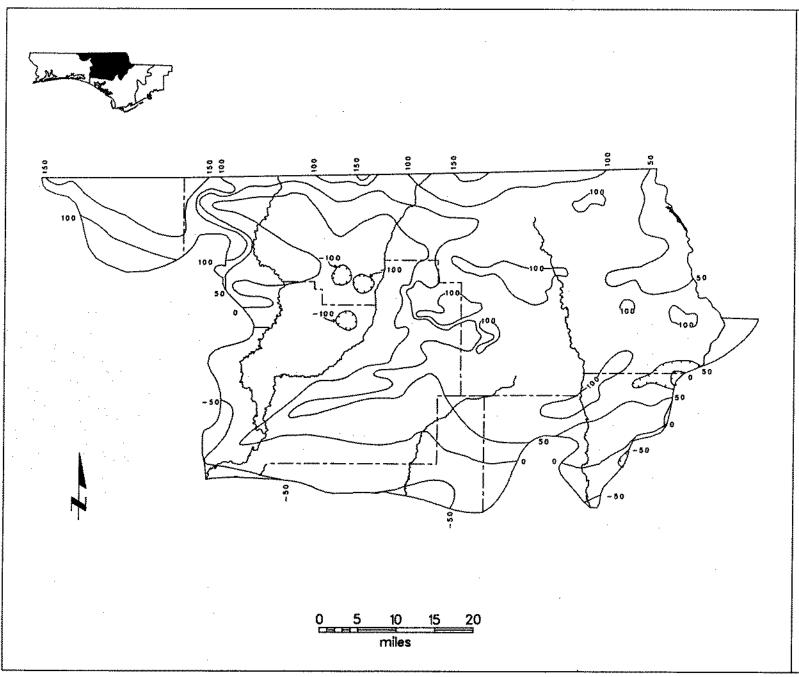
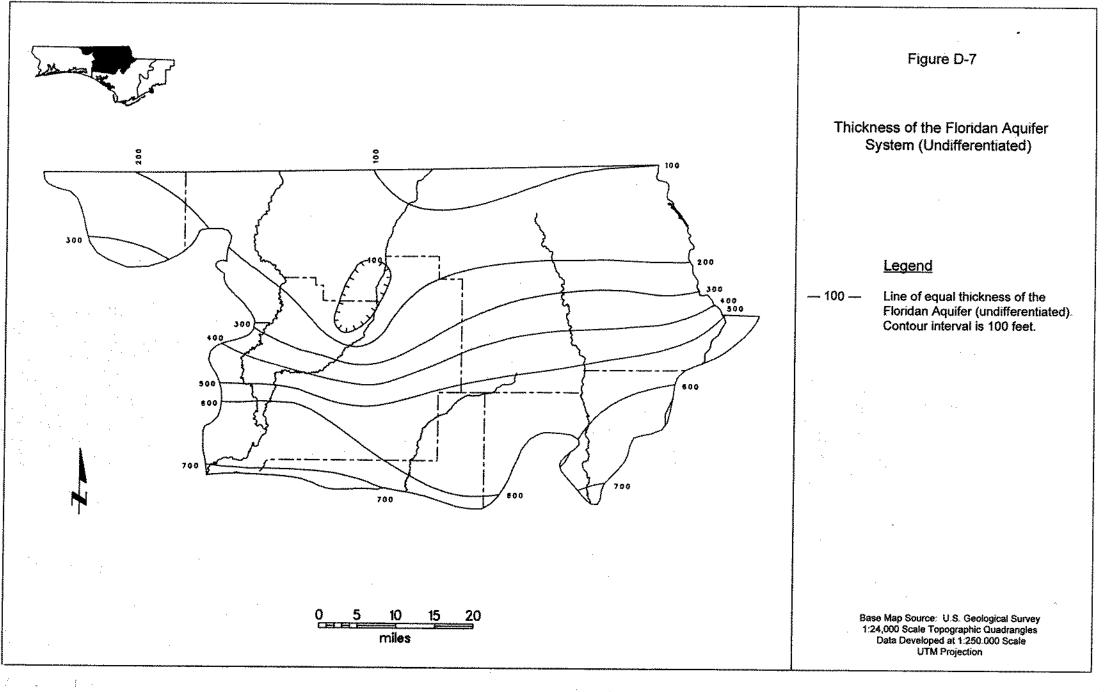


Figure D-6

Altitude of the Top of the Floridan Aquifer System

### Legend

— 50 — Structural contour showing altitude of the top of the Floridan Aquifer System, Contour interval is 50 feet. Datum is sea level.



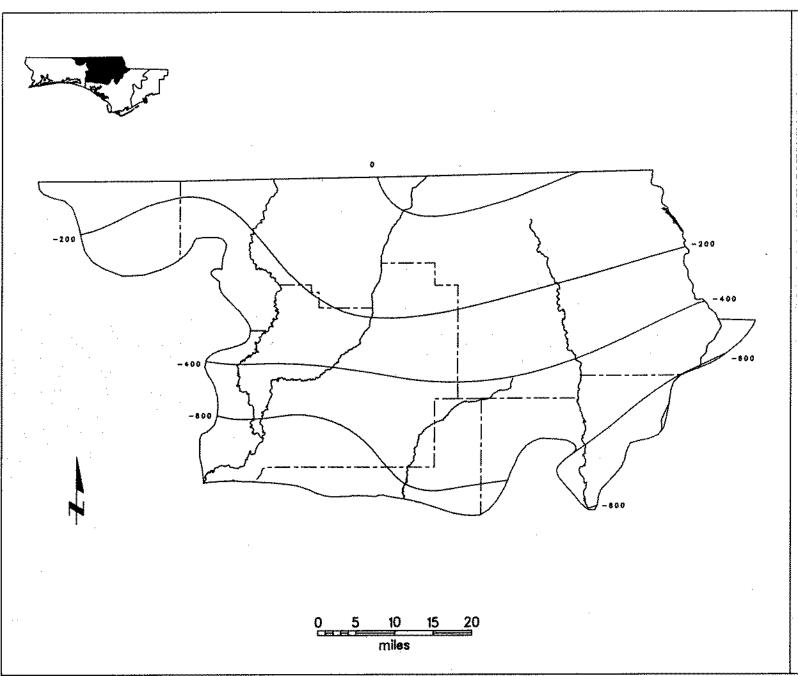


Figure D-8

Altitude of the Top of the Sub-Floridan System

### Legend

— -200 — Structural contour showing altitude of the top of the Sub-Floridan System.

Contour interval is 200 feet.

Datum is sea level.

Base Map Source: U.S. Geological Survey 1:24,000 Scale Topographic Quadrangles Data Developed at 1:250,000 Scale UTM Projection

Sant Francis

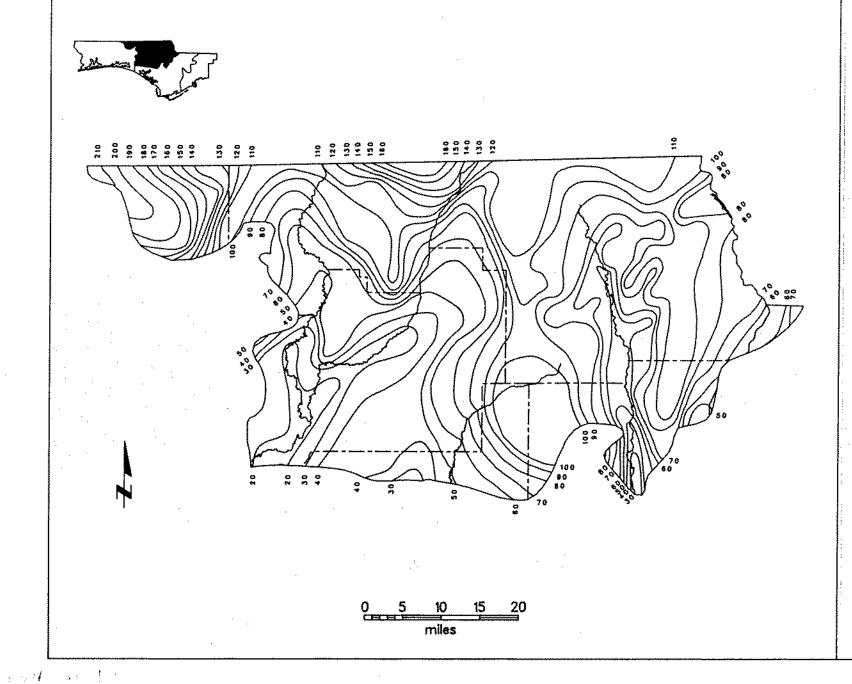


Figure D-9

Potentiometric Surface of the Floridan Aquifer System, May 1986

### Legend

— 10 — Potentiometric contour showing altitude at which water level would have stood in tightly cased wells; dashed where approximate.
 Contour interval is 10 feet.
 Datum is sea level.

Modified from Wagner, 1989

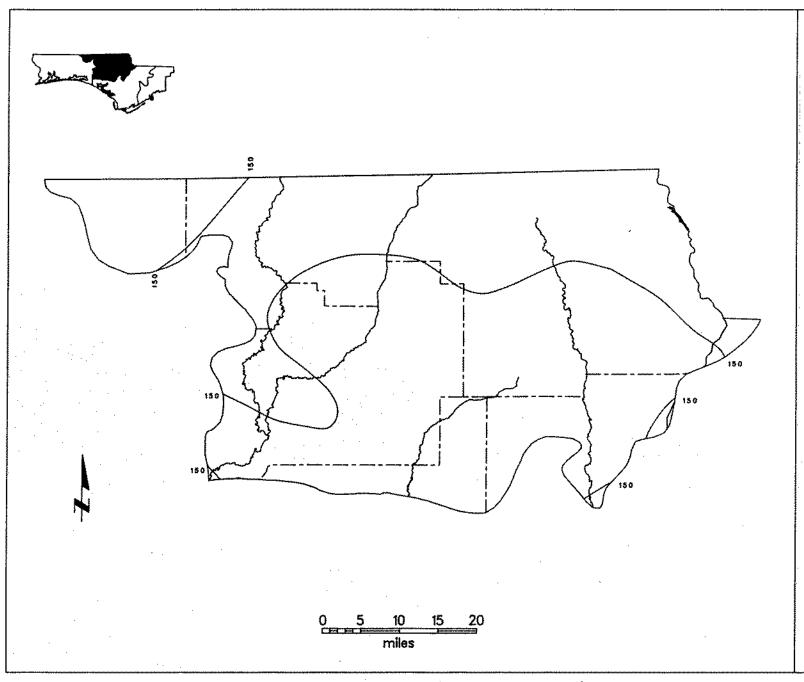


Figure D-10

Total Dissolved Solids Concentrations of Ground Water in the Floridan Aquifer System

### Legend

- 150 - Line of equal total dissolved solids concentration in milligrams per liter (mg/L).

Concentrations greater than 500 mg/L exceed recommended limits for drinking water. Wells tapping deeper portions of aquifer may yield water with concentrations that exceed 500 mg/L.

# TABLE DI.- TYPICAL LITHOLOGY OF HYDROGEOLOGIC SYSTEM WITHIN THE DOUGHERTY KARST REGION

### SURFICIAL AQUIFER SYSTEM

- \* Unit may be absent in portions of region.
- \* Clayey sands, sands, clays, sandy clays; some gravel; lithology variable and discontinuous due to sedimentation and due to karst processes.

### **INTERMEDIATE SYSTEM**

- \* Unit may be absent in various portions of region.
- \* Lithology variable and discontinuous due to karst processes.
- Clays, sandy clays and clayey sands, calcareous; mollusks shells may be abundant.

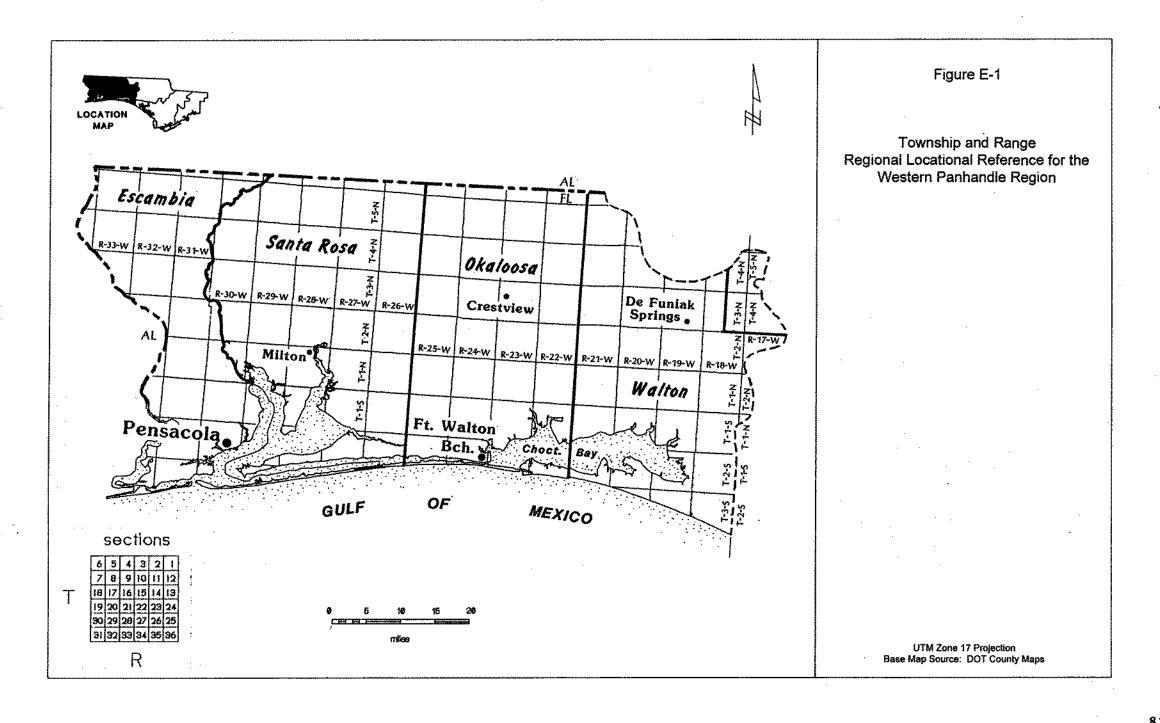
### FLORIDAN AQUIFER SYSTEM

- \* Fine, quartz sand within an argillaceous limestone; gray and white sandy calcareous clays; sparsely fossiliferous; can be silty and very sandy; sand scattered throughout interval. This portion is absent in northern portion of region.
- \* Tan to buff limestone, dolomitic limestones and dolomitic to calcareous clays; porous and fossiliferous. This portion of unit is absent in northern portion of region.
- \* Generally light color ranging from white to cream to light gray, slightly glauconitic, homogeneous (massive) and generally impermeable, very soft; abundant fossil fauna. This portion of unit is absent in northern portion of region.
- \* White to cream to light yellow colored, soft, granular, permeable, highly fossiliferous, pure limestone; frequently composed of almost entirely foraminifera tests; frequently recrystallized to dense limestone. Becomes glauconitic and sandy and greenish gray in color near top of next unit; often large flat foraminifera; sometimes silicified in northwest part of region. This portion of unit may be sporadically absent in the west-northwest portion of region.

### **SUB-FLORIDAN SYSTEM**

\* Upper most beds calcareous clays, generally blue to blue gray; fine to coarse sand, interbedded sandy limestone; also calcareous sand, calcareous siltstone, and sandstone; unit increases in clay content downward and grades to dense clay.

# APPENDIX E WESTERN PANHANDLE REGION



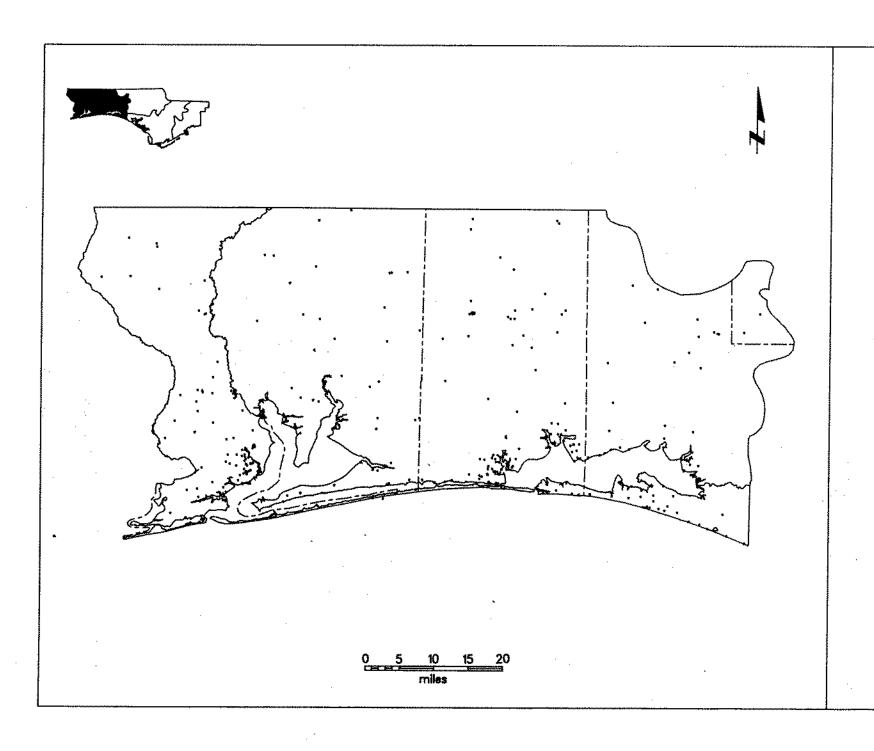
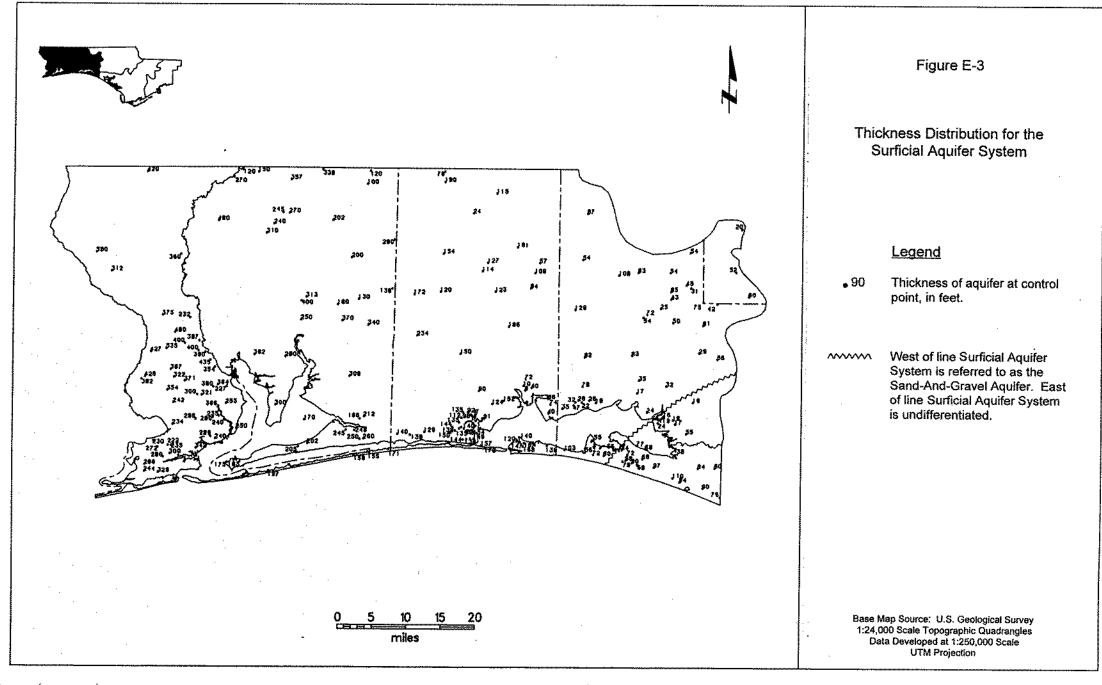


Figure E-2

Distribution of Hydrogeologic Data Control

### <u>Legend</u>

Control site with geophysical log data.



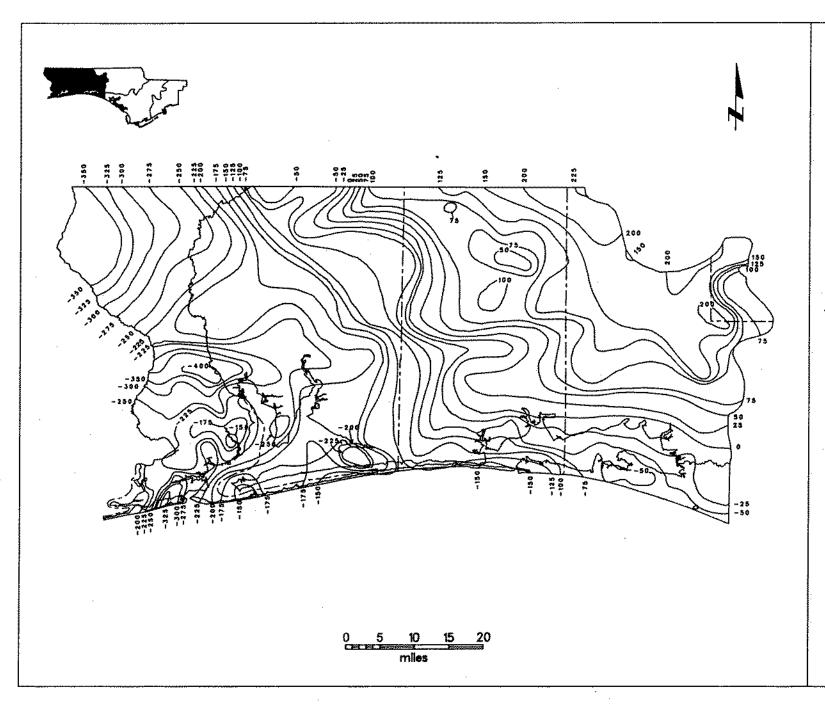
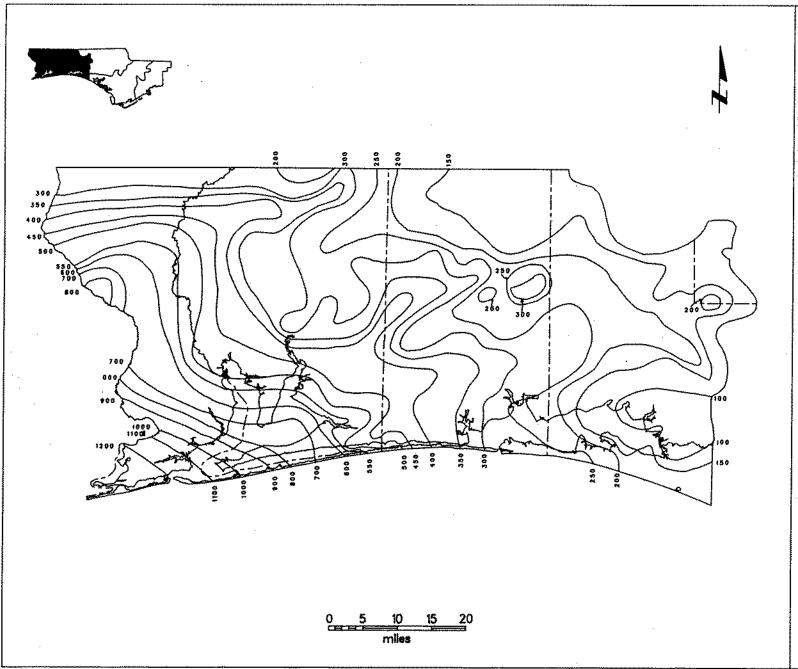


Figure E-4

Altitude of the Top of the Intermediate System

### <u>Legend</u>

— 50 — Structural contour showing altitude of the top of the Intermediate System.
Contour interval is 25 feet.
Datum is sea level.



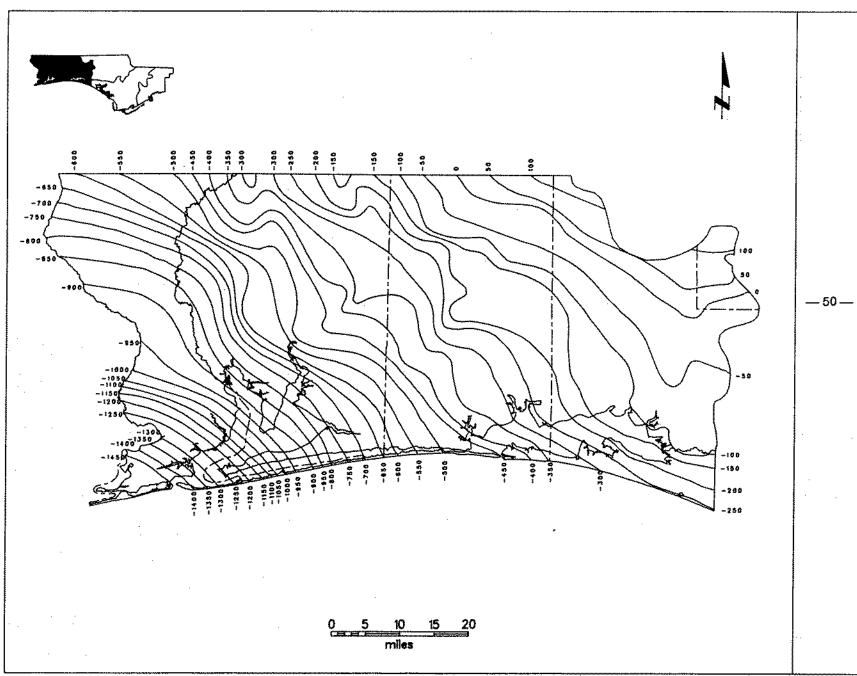
Alto de la se

Figure E-5

Thickness of the Intermediate System

### Legend

— 100 — Line of equal thickness of the Intermediate System.
 Contour interval is 100 feet with supplementary contours at 50 foot intervals.



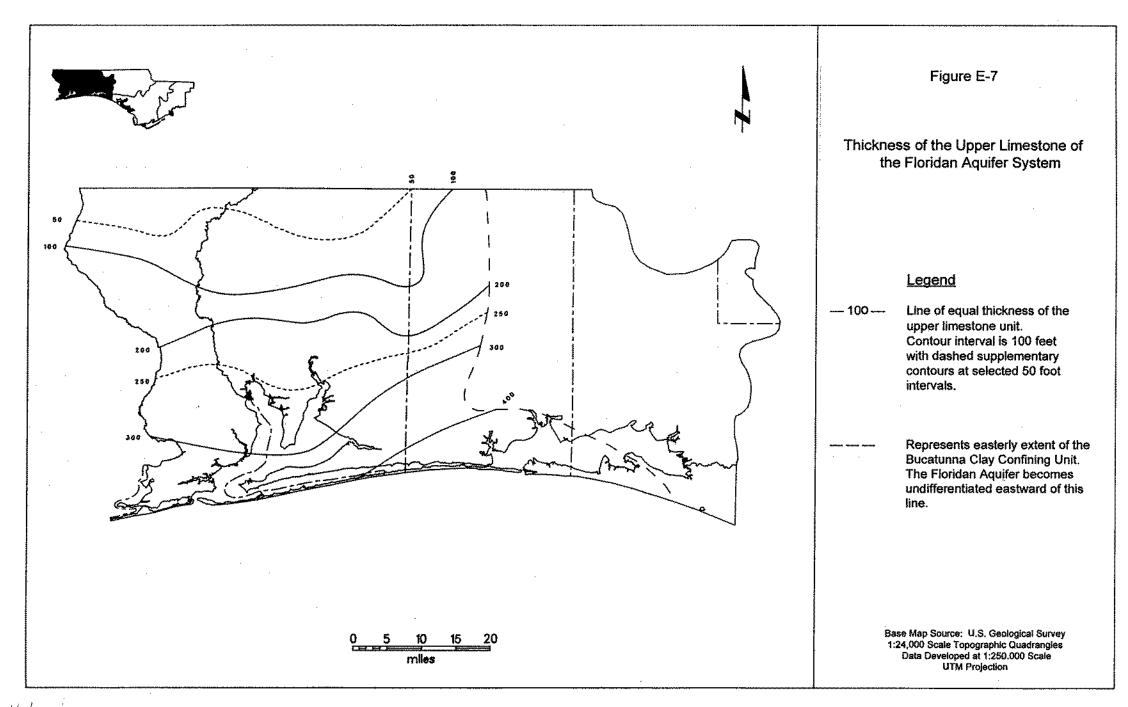
Altitude of the Top of the Floridan Aquifer System

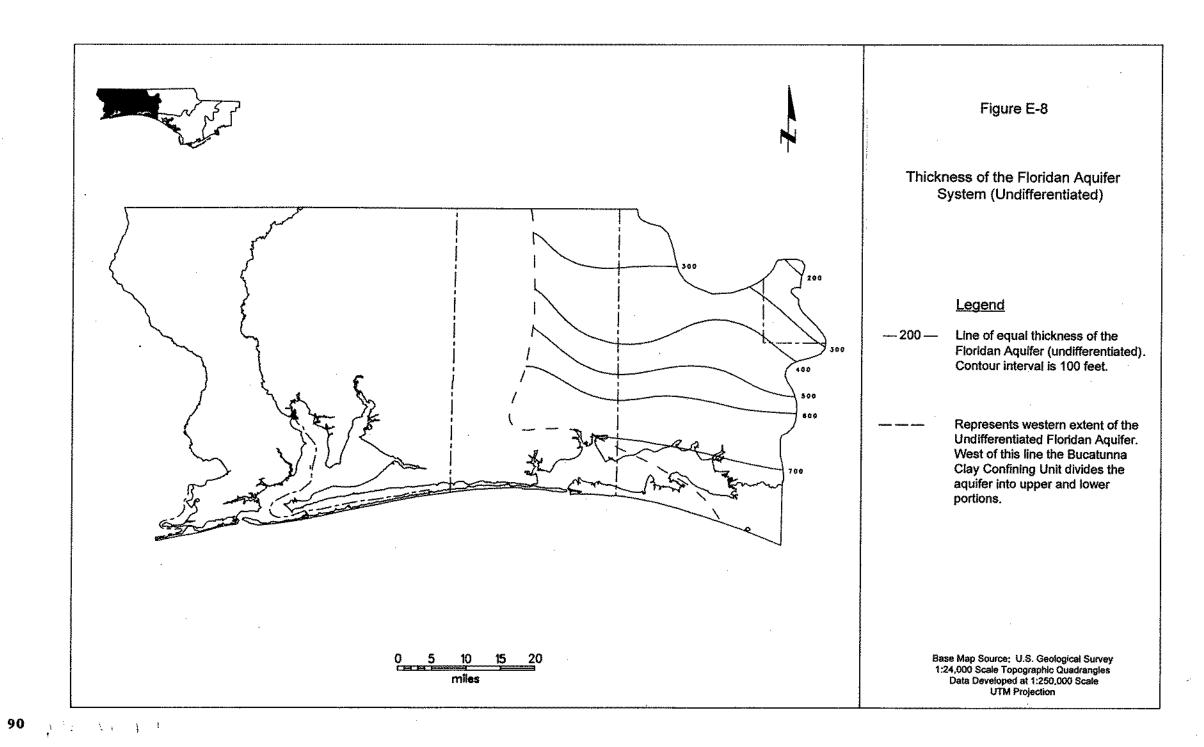
### Legend

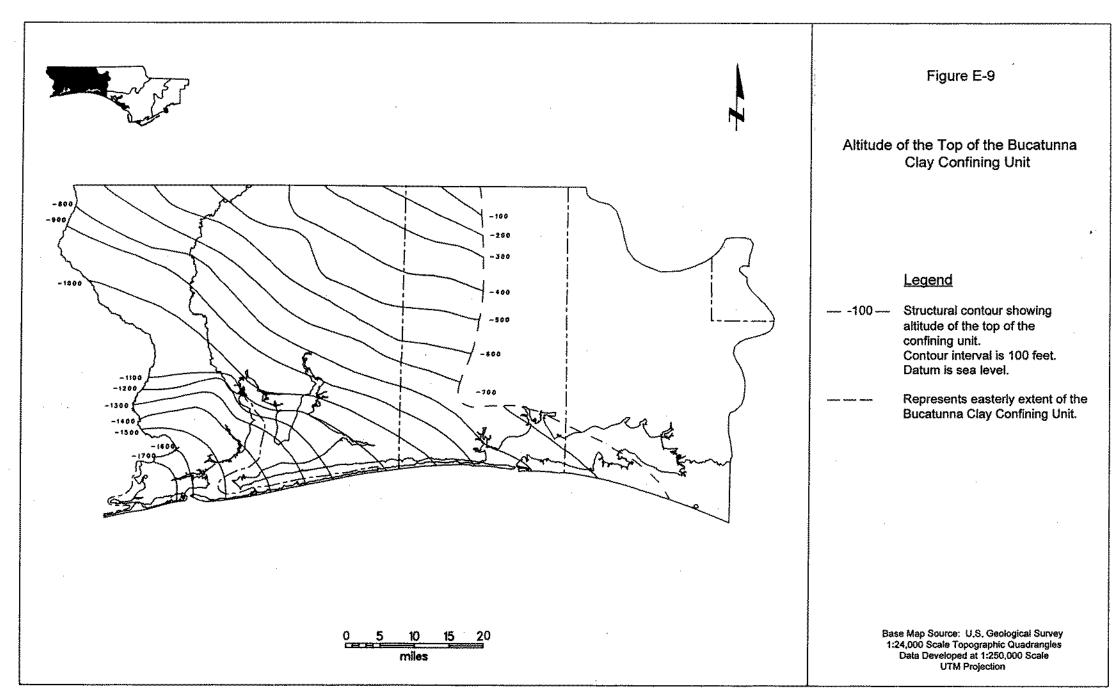
- 50 — Structural contour showing altitude of the top of the Florldan Aquifer System.

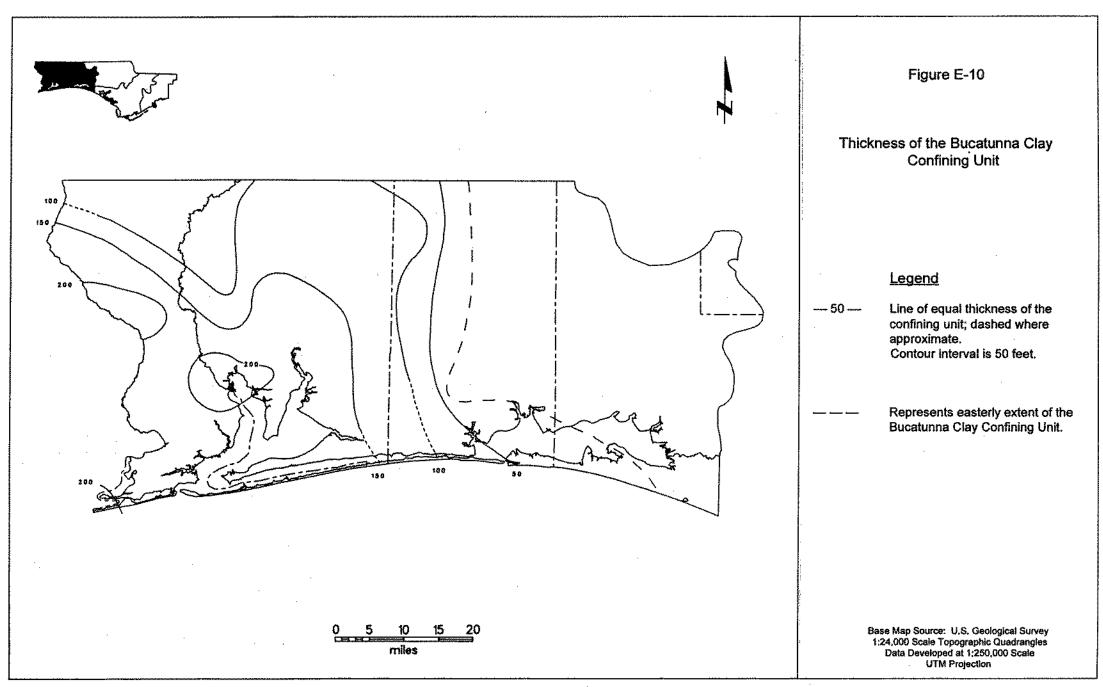
Contour interval is 50 feet.

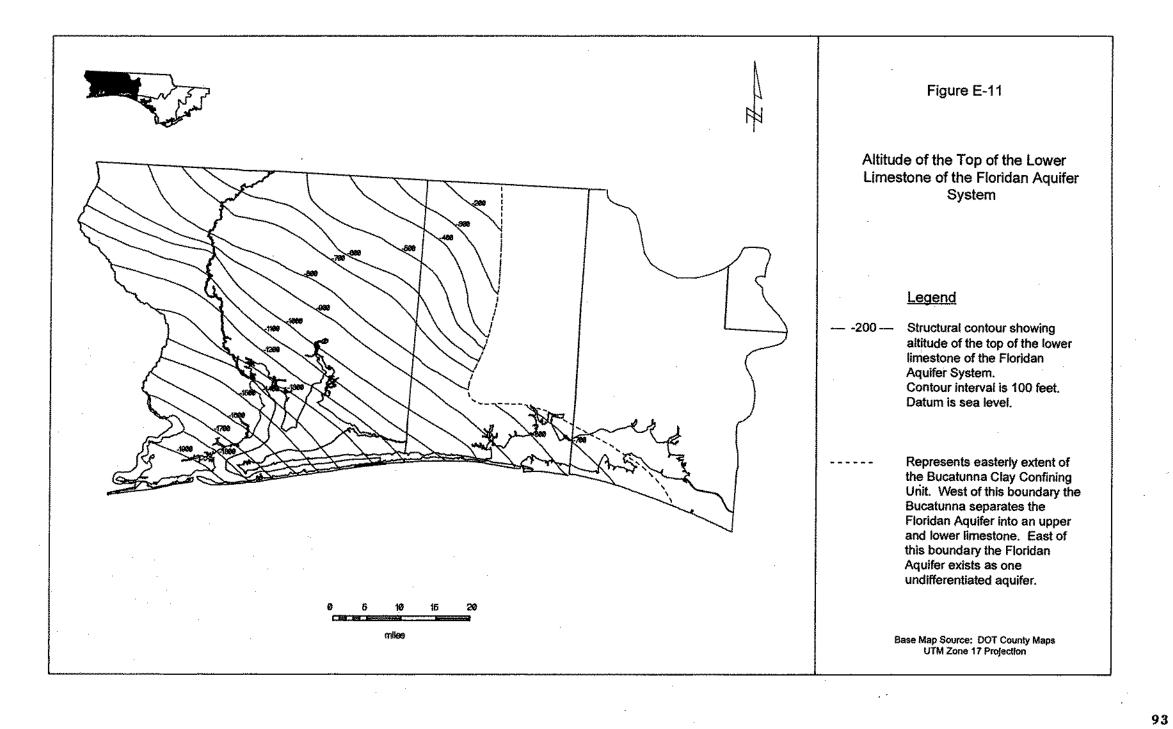
Datum is sea level.

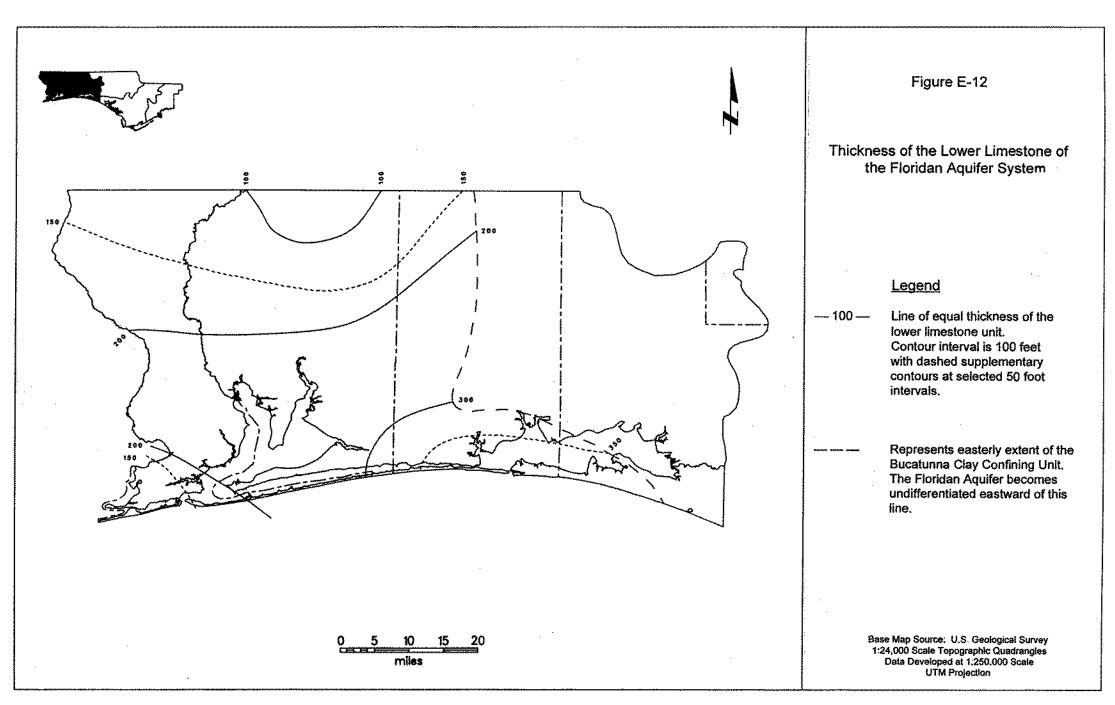


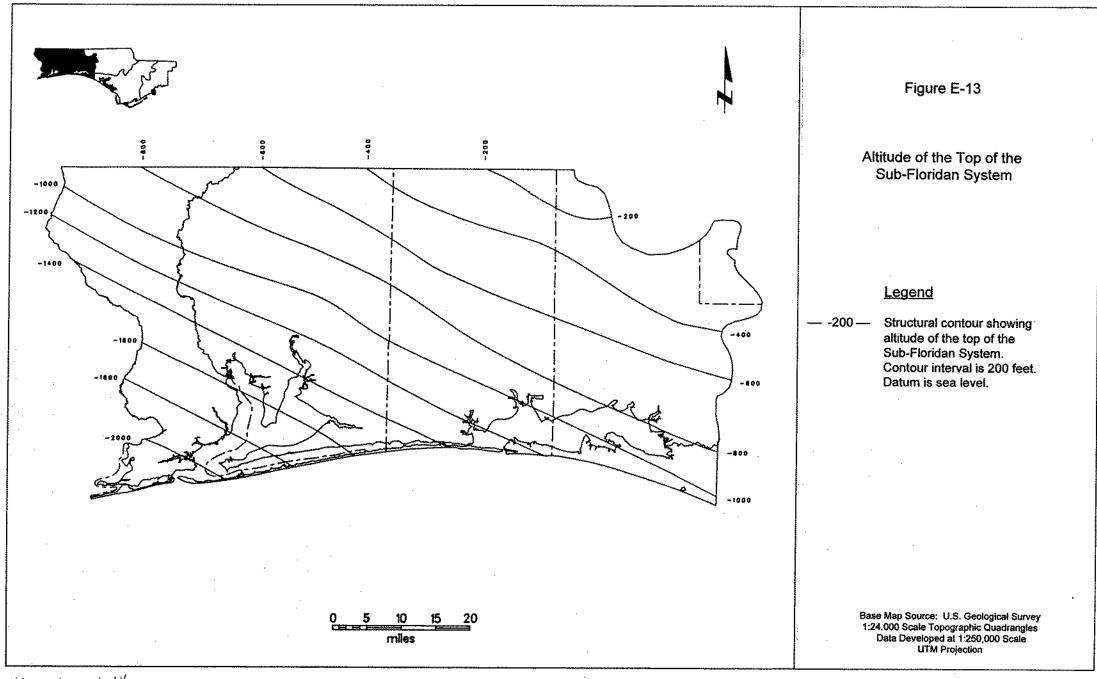












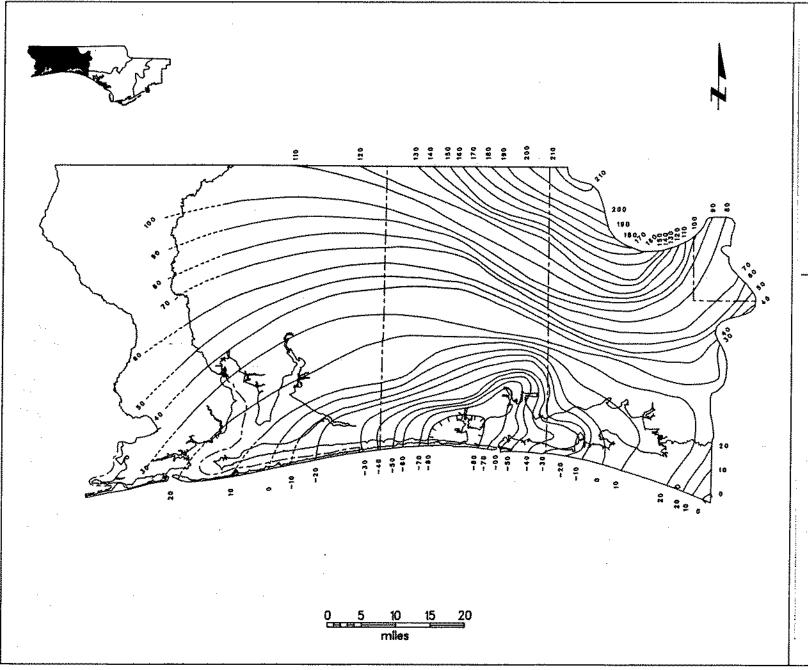


Figure E-14

Potentiometric Surface of the Floridan Aquifer System, May 1986

### <u>Legend</u>

Potentiometric contour showing altitude at which water level would have stood in tightly cased wells; dashed where approximate.
 Contour interval is 10 feet.
 Datum is sea level.

Modified from Wegner, 1989

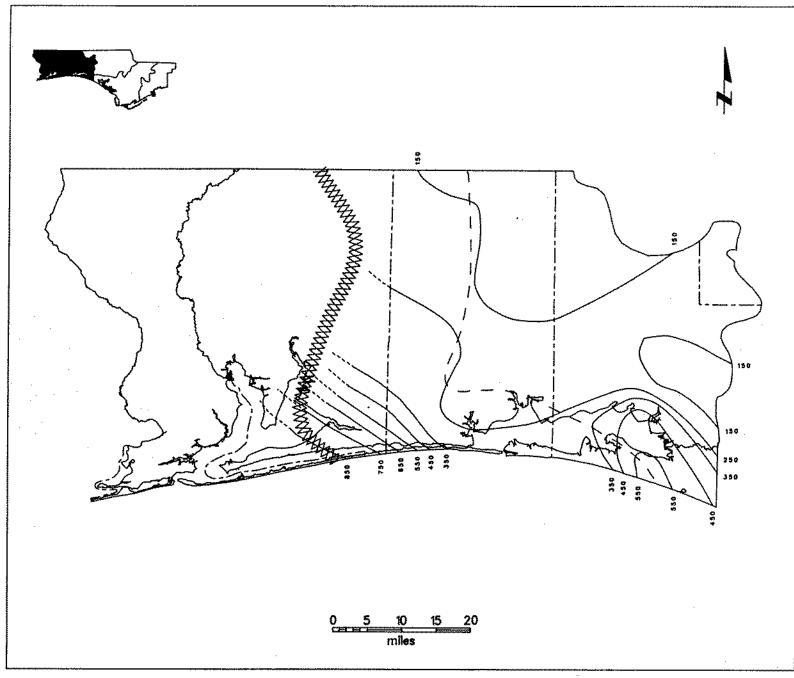


Figure E-15

Total Dissolved Solids Concentrations for Ground Water from the Floridan Aquifer System

### Legend

— 150 — Line of equal total dissolved solids concentration in milliligrams per liter (mg/L).

Contour interval is 100 mg/L.

Concentrations greater than 500 mg/L exceed recommended limits for drinking water. Wells tapping deeper portions of aquifer may yield water with concentrations that exceed 500 mg/L.

 Represents easterly extent of the Bucatunna Clay Confining Unit.
 The Floridan Aquifer becomes undifferentiated eastward of this line.

Westward extent for utilization of the Floridan Aquifer as a drinking water source. West of line aquifer becomes more mineralized.

## TABLE EI.- TYPICAL LITHOLOGY OF HYDROGEOLOGIC SYSTEM WITHIN THE WESTERN EMBAYMENT REGION

### SURFICIAL AOUIFER SYSTEM (INCLUDES SAND-AND-GRAVEL AOUIFER)

\* Unfossiliferous sand, clay, gravel; discontinuous layers; nonindurated to poorly indurated with clay, occasionally iron cement; limonite; accessories include heavy minerals, mica, phosphate, limestone, and carbonized wood; variable in color ranging from white to orange to yellow to pink/red hues; lithology changes abruptly over short distances; poorly sorted ranging from very fine to very coarse; few pebbles are silicified oolitic limestone; sands grade to siltstones and clays; clays occur in lenses; beds in underlying unit are much more clayey.

### INTERMEDIATE SYSTEM

- \* Generally light brown to light gray to olive gray clayey, numerous shell beds, fossiliferous material; sand, gravel, and clay; clay acts as cementing agent for the unconsolidated, poorly consolidated clastics; minute mollusks abundant; accessories pyrite, glauconite, and mica, carbonized wood fragments, and lignite.
- \* North and East: Sandy clay or clayey sand to shell marl to pure sand or clay; accessories phosphate, glauconite, heavy mineral, pyrite and mica; thin limestone beds, micritic; poorly to moderately consolidated with clay or carbonate cement; fossils include bryozoans, mollusks, for aminifera, echinoids, and ostracods.
- \* West: Becomes more clayey, less sand; consists of tough, dark to light gray to green clay, also brownish gray; silty, variable amounts of very fine to very coarse sand; pieces of carbonized wood and plant remains; micaceous, calcareous; minor amounts pyrite; mollusk shells present and foraminifera abundant; also light gray to brownish gray fine to very coarse sand.
- \* Coastal South-Southeast: Poorly consolidated, sandy, clayey, microfossiliferous limestone becomes more clayey and phosphatic with depth and to the north. Grades to a clay unit west and a clay, sandy clay unit north with the loss of carbonate.

### UPPER LIMESTONE OF THE FLORIDAN AQUIFER SYSTEM

- Light gray to grayish white, hard limestone; sand beds locally common in central and north; green and brown clay; bits of lignite; also gray to light gray, hard, highly, porous or vesicular limestone and dolomitic limestone; sucrosic dolomite; also cream to buff fossiliferous limestone; interbedded limestone and dolomite; includes glauconitic clay, pyrite, calcite sand; moderate to well indurated.
- \* South-Southeast: White to light gray moderately indurated, granular, fossiliferous, comented sand-sized detrital calcite, micritic limestone; more dolomitic toward west; accessories pyrite, phosphate, mica, clay, calcite, glauconite and sand.

### **BUCATUNNA CLAY CONFINING UNIT**

- Moderate brown to dusky yellow brown clay; accessories include sand, phosphate; sparsely fossiliferous.
- \* Western Portion: Sand disseminated throughout clay; thin limestone bed occurs within near bottom portion; also dark gray to olive green, soft dense, calcareous, silty to sandy clay; flecks of carbonized wood and small amount of pyrite.
- Unit pinches out toward the east-northeast in around Okaloosa County and Walton County.

### LOWER LIMESTONE OF THE FLORIDAN AQUIFER SYSTEM

\* Limestone varies from white to light gray, chalky, and extremely fossiliferous to tan, sucrosic dolomite; limestone and dolomite are interlayered; glauconite and calcite present in minor amounts; moderately indurated; micritic or dolomitic cement; foraminifera, mullusks, bryozoan.

#### SUB-FLORIDAN SYSTEM

 Cream, sandy, pryritic, glauconitic, argillaceous limestone, clay and sand, calcareous; also green gray to dark gray, glauconitic, arenaceous and calcareous shale; argillaceous sandstone.